



**Fisheries** Organization

Serial No. N5480

NAFO/FC Doc. 08/1 (Revised)

# Northwest Atlantic Fisheries Organization Conservation and Enforcement Measures

#### TABLE OF CONTENTS

Article 1 – Scope	. 4
Article 2 – Definitions	. 4
CHAPTER 1 CONSERVATION AND MANAGEMENT MEASURES	. 4
Article 3 – Quotas	
Article 4 – Cod in Divisions 2J3KL	
Article 5 – Shrimp in Division 3M.	
Article 6 – Shrimp in Division 3L.	
Article 7 – Greenland halibut in Subarea 2 and Divisions 3KLMNO	
Article 8 – Greenland halibut in Subarea 2 and Divisions 3KLMNO – Additional control measures	
Article 9 – 3NO Cod Conservation Plan and Rebuilding Strategy	
Article 10 – Quota Adjustments	
Article 11 – By-Catch Requirements	
Article 12 – Gear Requirements	
Article 13 – Minimum Fish Size Requirements	
Article 14 – Area and Time Restrictions	
Article 15 – Coral Protection Zone	. 11
Article 16 – Conservation and Management of Sharks	
CHAPTER Ibis BOTTOM FISHERIES IN THE NAFO REGULATORY AREA	
Article 1 – Purpose and definitions	
Article 2 – Identification of existing bottom fishing areas (footprint)	
Article 3 – Bottom fishing activities in new fishing areas	
Article 4 – Assessment of bottom fishing	
Article 5 – Encounters with vulnerable marine ecosystems	. 15
Article 6 – Review	. 15
CHAPTER II CONTROL MEASURES	. 15
Article 17 – Authorization to Fish	
Article 18 – Chartering Arrangements	
Article 19 – Vessel Register	
Article 20 – Vessel Requirements	
Article 21 – Marking of Gear	. 17
Article 22 – Product Labelling Requirements	17
CHAPTER III MONITORING OF FISHERIES	. 17
Article 23 – Recording of Catch and Stowage	
Article 24 – Reporting of Catch and Fishing Effort	
Article 25 – Vessel Monitoring System (VMS)	
Article 26 – Communication of Catches	
Article 27 – Observer Program	
CHAPTER IV JOINT INSPECTION AND SURVEILLANCE SCHEME	
Article 28 – General Provisions	
Article 29 – Notification Requirements	
Article 30 – Inspectors	
Article 31 – Surveillance Procedure	
Article 32 – Inspection Procedure	. 22

Article 33 – Obligations of Vessel Masters During Inspection	23
Article 34 – Inspection Reports	23
Article 35 – Procedures to Deal with Infringements	24
Article 36 – Serious Infringements	24
Article 37 – Enhanced Follow-up with regard to certain Serious Infringements	25
Article 38 – Follow Up to Infringements	26
Article 39 – Enforcement Measures	26
Article 40 – Treatment of Reports from Inspectors	26
Article 41 – Report on Infringements	26
Article 42 – Reports on Inspection and Surveillance Activities	27
Article 43 – Interpretation or Application	27
CHAPTER V INSPECTIONS IN PORT	27
Article 44 – Port Inspection Procedures	27
Article 45 – Transmission of Port Inspection Reports	27
CHAPTER VI SCHEME TO PROMOTE COMPLIANCE BY NON-CONTRACING PARTY VESSELS	
	28
Article 46 – Scope and Objectives	20 28
Article 40 – Scope and Objectives	20
	28
Article 48 – Inspections at Sea	28 28
Article 48 – Inspections at Sea Article 49 – Inspections in Port	28 28
Article 49 – Inspections in Fort	28 29
Article 50 – Prising Activities and establishment of a Provisional List	29
Article 52 – Establishment of the IUU List	29 29
Article 53 – Follow-up Action	30
Article 55 – Follow-up Action Article 54 – Actions vis-à-vis Flag States	31
CHAPTER VII ELECTRONIC REPORTING, SATELLITE TRACKING AND OBSERVERS	31
Article 55 – Scope	31
Article 56 – Implementation	31
Article 57 – Daily Reports Article 58 – Data Collection/Compilation/Analysis	31 32
Article 58 – Data Conection/Compitation/Anarysis	32 32
Article 60 – Evaluation	32 32
	52
ANNEX I.A. ANNUAL QUOTA TABLE	33
ANNEX I.B EFFORT ALLOCATION SCHEME FOR SHRIMP FISHERY IN THE NAFO REGULATORY	00
	36
ANNEX II LIST OF SPECIES	37
ANNEX III MINIMUM FISH SIZE	40
ANNEX IV FORMATS FOR REGISTER OF VESSELS	41
ANNEX V FISHING VESSEL CODES	43
ANNEX VI GEAR CODES	44
ANNEX VII VESSEL DOCUMENTS	45
ANNEX VIII RECORDING OF CATCH (LOGBOOK ENTRIES)	46
ANNEX IX VMS DATA FORMAT	47
ANNEX X FORMAT FOR THE COMMUNICATION OF CATCHES AND REPORTS BY FISHING VESSELS.	<b>48</b>
ANNEX XI REPORT OF INSPECTION	
ANNEX XII SURVEILLANCE REPORT FORM	52
	52 56
ANNEX XIII PORT INSPECTION REPORT	
ANNEX XIII PORT INSPECTION REPORT ANNEX XIV MESH MEASUREMENTS AND GAUGES	56
ANNEX XIII PORT INSPECTION REPORT ANNEX XIV MESH MEASUREMENTS AND GAUGES ANNEX XV AUTHORIZED TOPSIDE CHAFERS	56 58
ANNEX XIII PORT INSPECTION REPORT ANNEX XIV MESH MEASUREMENTS AND GAUGES	56 58 64
ANNEX XIII PORT INSPECTION REPORT ANNEX XIV MESH MEASUREMENTS AND GAUGES ANNEX XV AUTHORIZED TOPSIDE CHAFERS ANNEX XVI DOCUMENT OF IDENTITY ANNEX XVII INSPECTION PENNANTS	56 58 64 66
ANNEX XIII PORT INSPECTION REPORT ANNEX XIV MESH MEASUREMENTS AND GAUGES ANNEX XV AUTHORIZED TOPSIDE CHAFERS ANNEX XVI DOCUMENT OF IDENTITY ANNEX XVII INSPECTION PENNANTS ANNEX XVIII INSPECTION SEAL	56 58 64 66 69
ANNEX XIII PORT INSPECTION REPORT ANNEX XIV MESH MEASUREMENTS AND GAUGES ANNEX XV AUTHORIZED TOPSIDE CHAFERS ANNEX XVI DOCUMENT OF IDENTITY ANNEX XVII INSPECTION PENNANTS	56 58 64 66 69 70

ANNEX XX(B) WEEKLY REPORTS	76
ANNEX XX(C) PRODUCT FORM CODES	77
ANNEX XXI SHRIMP TOGGLE CHAINS	78
ANNEX XXII DATA EXCHANGE FORMAT AND PROTOCOLS	80
ANNEX XXIII CONSTRUCTION AND USE OF BOARDING LADDERS	85
ANNEX 1 TO CHAPTER Ibis	86

CEM Article/Annex (new numbers)	Source
Article 6.4	FC Doc. 06/12
Article 9	FC Doc. 06/11
Article 10.1e)	FC Doc. 06/9
Article 12.1	FC Doc. 06/8
Articles 12.5-12.10	FC Doc. 06/5
Article 19.1	FC Doc. 06/12
Article 20.5	FC Doc. 06/11
Article 20.6	FC Doc. 06/12
Article 22.7	STACTIC Report, September 2006, item 6vi
Article 22.8	FC Doc. 06/6
Article 23.2 and Article 23.4	STACTIC Report, September 2006, item 6vi
Articles 34-38	FC Doc. 06/11
Articles 44.2-44.3	GC Doc. 06/4
Article 48.3	GC Doc. 06/4
Article 49.5	GC Doc. 06/4
Article 49.6	GC Doc. 06/4
Article 49.8	GC Doc. 06/4
Article 50	GC Doc. 06/4
Articles 52-57	FC Doc. 06/13
Annex I.A	Annual Quota Table (2007)
Annex I.B	Effort Allocation Scheme for Shrimp Fishery in
Allilex I.D	the NAFO RA Division 3M, 2007
Annex XX(a)1 (title only)	FC Doc. 06/13
Annex XXII	STACTIC Report, September 2006, item 6vi

## Amendments Adopted at Annual Meeting, September 2006

#### Amendments Adopted at Annual Meeting, September 2007

CEM Article/Annex (new numbers)	Source
Article 2.10	FC Doc. 07/11
Article 3.6	FC Doc. 07/19
Article 7.6.d)	FC Doc. 07/9
Article 8	FC Doc. 07/9
Article 9	FC Doc. 07/8
Article 11.1.a)	FC Doc. 07/6
Article 12.1.f)	FC Doc. 07/7
Article 15	FC Doc. 07/18
Article 18.2 and 18.10	FC Doc. 07/17
Article 26.1c) and 26.3 (table)	FC Doc. 07/15
Article 33.1.c)-d)	FC Doc. 07/10
Article 36.1.i)	FC Doc. 07/9
Article 52.6	FC Doc. 07/16
Article 60	FC Doc. 07/14
Annex I.A.	FC Doc. 07/5 (re footnote 19)
Annex I.A	Annual Quota Table (2008)
Annex I.B	Effort Allocation Scheme for Shrimp Fishery in
Alliex I.B	the NAFO RA Division 3M, 2008
Annex X.2) - X.5)	FC Doc. 07/15
Annex XIII.A.6 and B.6	FC Doc. 07/13
Annex XX(c)	FC Doc. 07/12
Annex XXII.E	FC Doc. 07/15
Annex XXIII	FC Doc. 07/10

# Amendments Adopted at FC Intersessional Meeting, May 2008

CEM Chapter/Article	Source
Chapter Ibis, Art. 1-6	FC Doc. 08/3 (Bottom fisheries)

#### Article 1 – Scope

- 1. These Measures shall, unless otherwise provided, apply to all fishing vessels used or intended for use for the purposes of commercial fishing activities conducted on fisheries resources in the Regulatory Area as defined in Article I of the NAFO Convention.
- 2. Unless otherwise provided, research vessels shall not be restricted by conservation and management measures pertaining to the taking of fish, in particular, concerning mesh size, size limits, closed areas and seasons.

#### **Article 2 - Definitions**

- 1. "fishing vessel" means any vessel which is or has been engaged in fishing activities, including fish processing vessels and vessels engaged in transhipment or any other activity in preparation for or related to fishing, including experimental or exploratory fishing;
- 2. "research vessel" means any permanent research vessel or vessel normally engaged in fishing activities or fisheries support activity employed or chartered for fishery research, which has been duly notified to the Executive Secretary;
- 3. "fishing activities" means fishing, fish processing operations, the transhipment of fish or fish products, and any other activity in preparation for or related to fishing in the Regulatory Area.
- 4. "inspector" means an inspector of the fishery control services of the Contracting Parties assigned to the Joint Inspection and Surveillance Scheme in Chapter IV.
- 5. "fishing trip" means the time beginning when the vessel enters the Regulatory Area and ending when the vessel leaves the Regulatory Area and all catch on board from the Regulatory Area is unloaded or transhipped.
- 6. "non-Contracting Party vessel" means any vessel not flagged to a Contracting Party, including vessels for which there are reasonable grounds for suspecting them to be without nationality.
- 7. "IUU fishing" means activities as defined in paragraph 3 of the FAO International Plan of Action to prevent, deter and eliminate illegal, unreported and unregulated fishing.
- 8. "IUU List" means the list, established pursuant to Articles 51.6 and 52 of Chapter VI, containing the particulars of vessels that have been found by the General Council to have engaged in IUU fishing.
- 9. "Provisional List" means the list, established pursuant to Article 51 of Chapter VI, containing the particulars of vessels that have been identified as having engaged in fishing activities, according to information received pursuant to Articles 47 to 50 or information received in reports pursuant to Article 52 of Chapter VI.
- 10. "Transhipment" means the transfer, over the side, of any quantity of fisheries resources or products thereof retained on board, from one fishing vessel to another.

## **Chapter 1**

#### CONSERVATION AND MANAGEMENT MEASURES

#### Article 3 - Quotas

- 1. Each Contracting Party shall limit its catches of the stocks listed in Annex I.A so that neither the quota allocated to a Contracting Party nor the quota allocated to "Others" is exceeded.
- 2. Each Contracting Party to which a quota has been allocated shall close its fishery in the Regulatory Area for the stocks listed in Annex I.A on the date on which the accumulated reported catch, the estimated unreported catch, the estimated quantity to be taken before the closure of the fishery and the likely by-catches during the period to which the quota applies, equal 100 percent of the quota allocated to that Contracting Party. Such Contracting Party shall promptly notify the Executive Secretary of the date on which that Party will close its fishery for the stocks concerned. The Executive Secretary shall promptly inform all other Contracting Parties of such notification.
- 3. Each Contracting Party which has not been allocated a quota of a particular stock listed in Annex I.A shall be allowed to fish on the quota allocated to "Others". Those Contracting Parties shall notify the Executive Secretary, at least 48 hours in advance of each entry after a minimum of 48 hours of absence from the Regulatory Area, of their vessels intended to fish on such a quota. This notification shall, if possible, be accompanied with an estimate of the projected catch.
- 4. The Executive Secretary shall notify without delay and by the most rapid electronic means available all Contracting Parties of the date on which the accumulated reported catch, the estimated unreported catch, the estimated quantity to be taken before the closure of the fishery and the likely by-catches during the period to which the quota applies, equal 100 percent of the quota allocated to "Others" in Annex I.A for a particular stock. A vessel is not allowed to start a fishery after the date a notification of closure has been issued by the Secretariat.

- 5. Each Contracting Party which has not been allocated a quota for a particular stock shall, within 7 days of the date of issue of such electronic notification by the Executive Secretary, close its fishery in the Regulatory Area for that stock, except for by-catches in directed fisheries for other stocks.
- 6. Where no agreement can be reached by the Fisheries Commission on a NAFO managed stock, through either consensus or vote, the Fisheries Commission shall maintain the existing relative percentage quota shares for that stock, as reflected in Annex I. This shall be deemed to be a proposal of the Fisheries Commission pursuant to Articles XI and XII of the Convention for the succeeding calendar year.

## Article 4<sup>1</sup> - Cod in Divisions 2J3KL

- 1. The Fisheries Commission shall obtain annually the decision of Canada on the limit it has established for catches by Canadian fishers. This decision shall take into account the assessment of this stock by the Scientific Council. This limit shall be 95% of the TAC for this stock.
- 2. The Fisheries Commission shall establish a catch limit in the Regulatory Area that shall apply to the other Contracting Parties. This limit shall be 5% of the TAC for this stock.
- 3. The total of the catch limits set in accordance with paragraphs 1 and 2 shall constitute the TAC for 2J3KL cod.
- 4. The distribution key that shall apply for the 5% figure when the fishery in the Regulatory Area is resumed shall be 65.4% for the EU and 34.6% for the other Contracting Parties.

The measures in this article shall apply when a decision is taken to allow the resumption of fishing for cod in the Regulatory Area.

#### Article 5 - Shrimp in Division 3M

1. Each Contracting Party shall limit its shrimp fishing activities in Division 3M in accordance with Annex I B. With regard to shrimp, Division 3M shall be understood to mean Division 3M as well as that portion of Division 3L defined below (see also map in Fig. 1(1) in Article 14).

Point No.	Latitude	Longitude
1	47°20'0	46°40'0
2	47°20'0	46°30'0
3	46°00'0	46°30'0
4	46°00'0	46°40'0

- 2. Each Contracting Party with a track record in the period from 1 January 1993 to 31 August 1995 is permitted a minimum level of 400 fishing days per year. Each Contracting Party with no track record in this fishery in this period may fish for shrimp with one vessel for 100 fishing days per year.
- 3. Each Contracting Party shall closely monitor its vessels fishing shrimp in Division 3M and shall close its fishery when the number of fishing days available to that Party is exhausted. The number of fishing days shall be counted from vessel monitoring system (hereinafter "VMS") reports and shall include the days of entry into and exit from Division 3M. If a vessel is fishing for shrimp and other species on the same trip, the change of fishery shall be signalled and the number of fishing days counted accordingly.
- 4. Fishing days referred to in this Article are not transferable between Contracting Parties. Fishing days of one Contracting Party may only be utilized by a vessel flying the flag of another Contracting Party under the conditions laid down in Article 18.

#### Article 6 - Shrimp in Division 3L

- 1. With regard to shrimp, Division 3L shall be understood to mean Division 3L except that portion of 3L adjacent to Division 3M defined by footnote in Article 5 and Figure 1 in Article 14.
- 2. The quota allocated to Canada shall be fished within the Canadian zone. The remaining quota shall be allocated within the Regulatory Area between all other Contracting Parties.

<sup>&</sup>lt;sup>1</sup> The measures in this article shall not serve as a precedent in future years for the fixation of catch limits or the criteria for quota distribution of stocks of other species.

- 3. Contracting Parties shall not conduct exploratory or research fisheries which take catch beyond the quota allocated to the Contracting Party.
- 4. Prior to entry into any port, vessels or their representatives shall provide the competent port authority at least 24 hours before the estimated time of arrival with the following:
  - a) Estimated time of arrival;
  - b) Estimate of quantities of shrimp retained onboard;
  - c) Information on the Division or Divisions where the catches were taken.

#### Article 7 - Greenland halibut in Subarea 2 and Divisions 3KLMNO

- 1. Contracting Parties shall implement a fifteen-year rebuilding programme for the Greenland halibut stock in Subarea 2 and Divisions 3KLMNO.
- 2. The objective of this programme shall be to attain a level of exploitable biomass 5+ of 140,000 tonnes on average, allowing a stable yield over the long term in the Greenland halibut fishery.
- 3. For this purpose, a total allowable catch for the following years is established as follows:

2004: 20,000 tonnes 2005: 19,000 tonnes 2006: 18,500 tonnes 2007: 16,000 tonnes

The total allowable catch for subsequent years shall be established taking into account the progress made in the rebuilding of the stock.

- 4. The Scientific Council shall monitor and review the progress of the programme and submit each year an assessment thereon to the Fisheries Commission.
- 5. The total allowable catch from 2008 onwards may be adjusted by the Scientific Council advice. However, the total allowable catch shall not be set at levels beyond 15% less or greater than the total allowable catch of the preceding year.
- 6. The following specific measures shall be applicable with regard to the Greenland halibut fishery in Subarea 2 and Divisions 3KLMNO in respect of vessels 24 meters in length or greater:
  - a) Contracting Parties shall issue specific authorizations to vessels fishing for Greenland halibut (hereafter referred to as 'authorized vessels') and shall transmit the list of such vessels to the NAFO Secretariat.
  - b) Each Contracting Party shall allocate its quota for Greenland halibut among its authorized vessels.
  - c) Authorized vessels may only land Greenland halibut catches in designated ports.

To this end each Contracting Party shall designate ports of that Contracting Party in which landings of Greenland halibut are authorized and communicate a list of these ports to the Executive Secretary by 1 January 2006. Each Contracting Party shall transmit to the Executive Secretary any subsequent changes in the list at least 15 days before they enter into force. On the basis of this information the Executive Secretary shall establish a list of designated ports and transmit it as well as any subsequent changes to all Contracting Parties.

Prior to entry into any designated port authorized vessels or their representatives shall provide the competent port authority at least 48 hours before the estimated time of arrival with the following:

- i) Estimated time of arrival;
- ii) Estimate of quantities of Greenland halibut retained onboard;
- iii) Information on the zone or zones where the catches were taken.

Each landing shall be subjected to an inspection in port. The corresponding port inspection report shall be transmitted to the NAFO Secretariat within 14 working days from the date on which the inspection was completed. The NAFO Secretariat shall make these reports available to other Contracting Parties upon request.

d) Each Contracting Party shall ensure that its vessels authorized to fish for Greenland halibut shall communicate by electronic means, to its competent authorities, which shall transmit to the Executive Secretary, the following report:

Quantities of Greenland halibut, including nil catch returns, on a five day basis. When accumulated reported catch reaches 75% of the Contracting Party's quota this report shall be sent on a three day basis. The report shall for the first time be transmitted at the latest ten days after the entry into the Regulatory Area or after the beginning of the fishing trip.

The Executive Secretary shall forward this information to Contracting Parties with an inspection presence in the Regulatory Area.

- 7. Each Contracting Party shall adjust fishing effort commensurate with the available fishing opportunities.
- 8. In reviewing the implementation of this rebuilding plan, the Fisheries Commission may decide on additional measures to ensure the effective attainment of its objective.
- 9. Contracting Parties shall prohibit landings from non-Contracting Party vessels that have engaged in fishing activities in the Regulatory Area.
- 10. Contracting Parties fishing on the Others quota shall be subject to the notification and reporting requirements pursuant to Article 3, paragraph 3 and Article 24, paragraph 3 of the Conservation and Enforcement Measures.

#### Article 8 – Greenland halibut in Subarea 2 and Divisions 3KLMNO – Additional control measures

- 1. Vessels authorized in accordance with Article 7(6), may only enter into the Regulatory Area to fish for Greenland halibut if they have less than 50 tons of any catch on board.
- 2. a) However, where an authorized vessel has 50 tons or more of catches from outside the Regulatory Area held on board, it shall communicate to the Secretariat by e-mail or fax at the latest 72 hours prior to the entry (ENT) into the Regulatory area, the amount of catch on board, the position (latitude/ longitude) where the master estimates that the vessel will intend to commence fishing and the estimated time of arrival at the position.
  - b) The Secretariat shall transmit the information to any inspection vessels in the area. If an inspection vessel intends to carry out an inspection it shall communicate to the fishing vessel the coordinates of a checkpoint for an inspection to take place. The checkpoint shall be no more than 60 nautical miles from the position where the master estimates that the vessel will commence fishing. The inspection vessel intending to carry out the inspection shall also inform other inspection vessels that may be operating in the Regulatory Area.
  - c) If the Secretariat does not receive any notification from an inspection vessel within 24 hours of an intention to carry out an inspection, it shall immediately inform the fishing vessel that it may proceed to fish. The Secretariat shall inform inspection vessels and the flag-State FMC accordingly.
  - d) If the fishing vessel receives no communication from the Secretariat or an inspection vessel by the time it enters the Regulatory Area it may proceed to fish. Furthermore, the fishing vessel may commence fishing activities if the inspection vessel has not carried out the inspection within (3) hours following the arrival of the fishing vessel at the checkpoint.

#### Article 9 – 3NO Cod Conservation Plan and Rebuilding Strategy

- 1. Contracting Parties shall implement a Conservation Plan and Rebuilding Strategy for cod in Divisions 3NO guided by the following considerations:
  - avoidance of serious harm to reproductive potential of stock such as that arising from a continuously low or unproductive Spawning Stock Biomass;
  - sustained growth in total biomass/Spawning Stock Biomass over extended period;
  - improvement in recruitment from the current low levels in this stock; and
  - health of individuals in population as measured in fish condition/growth.
- This strategy is aimed at attaining a sustained level of Spawning Stock Biomass or recovery milestone above 60,000t (B<sub>LIM</sub>), consistent with the NAFO PA Framework.
- 3. For 2008 and subsequent years, Contracting Parties shall seek to achieve a targeted reduction of 40% from the average annual catch during 2004-2006 period or, through best efforts, specifically to keep incidental by-catch at the lowest possible level.
- 4. In the event the targeted reduction is not achieved, the Fisheries Commission will consider additional measures for subsequent years and Contracting Parties will consider additional measures.
- 5. Considering the importance of capelin as a food source, consistent with the ecosystem approach, the moratorium on 3NO capelin will continue until at least Dec 31, 2012.
- 6. Scientific Council shall monitor and review the progress of this Conservation Plan and Rebuilding Strategy and submit every third year, starting in 2010 an assessment of this progress to Fisheries Commission. Specifically, Scientific Council, starting in 2010, will report on annual biomass growth projected for the stock.

- 7. In the interim period, the Fisheries Commission will request Scientific Council to consider a range of possible management measures that may ensure the by-catch of 3NO cod is kept at its lowest possible level.
- 8. Scientific Council will review in detail the biological reference points in the Precautionary Approach Framework when the Spawning Stock Biomass has reached 30,000t.
- 9. No directed fishery will occur if the Spawning Stock Biomass remains below the recovery milestone (B<sub>LIM</sub>) of 60,000t. Before Spawning Stock Biomass increases above this level, Fisheries Commission should develop a strategy, following the Precautionary Approach, to ensure Spawning Stock Biomass remains above it.
- 10. Scientific Council may also outline any additional research or analyses required to assist Fisheries Commission in assessing recovery potential.

#### Article 10 - Quota Adjustments

- 1. When information satisfactory to the Executive Secretary indicates that there are reasonable grounds for believing that a quota of a Contracting Party has been taken, he shall within one working day inform that Contracting Party. Should that Contracting Party fail within 15 days either to cease fishing or to demonstrate that the quota has not been taken, the Executive Secretary shall so report without delay to the Fisheries Commission.
- 2. When the Fisheries Commission finds that vessels of a Contracting Party have taken more than the quota allocated to that Contracting Party, the Commission may adjust the corresponding quota for that Contracting Party in a succeeding quota period.
- 3. When the Fisheries Commission finds that a Contracting Party, contrary to the provisions of Article 3, has fished on a quota allocated to "Others" without reporting its intention to fish on that quota, failed to report its catches taken under such a quota, or continued a directed fishery under such quota after this fishery had been closed, the Commission may propose measures to compensate for damage caused to the stock. Such measures may include adjustments to quotas or the establishment of new quotas for that Contracting Party as appropriate.
- 4. Quota adjustments shall be made during the determination by the Fisheries Commission of relevant quotas for the following quota period, and shall not result in an increase in any other quota for the Contracting Party to which the quota adjustment applies. Any quota adjustment shall not result in an increase in the relevant quota for any other Contracting Party, unless the Commission determines that the increase will not cause further harm to the stock.

#### **Article 11 - By-catch Requirements**

- 1. By-catch retained on board
  - a) Vessels of a Contracting Party shall limit their by-catch to a maximum of 2500 kg or 10%, whichever is the greater, for each species listed in Annex I for which no quota has been allocated in that Division to that Contracting Party. These limitations shall also apply for redfish in Divisions 3LN in 2008. This provision will be subject to review by the Scientific Council and the Fisheries Commission for 2009.
  - b) In cases where a ban on fishing is in force or an "Others" quota has been fully utilized, the by-catch of the species concerned may not exceed 1250 kg or 5%, whichever is the greater.
  - c) The percentages in a) and b) are calculated as the percentage, by weight, for each species of the total catch retained on board. Catches of shrimp shall not be included in the calculation of by-catch levels of ground fish species.
- 2. By-catch in any one haul
  - a) If the percentages of by-catches in any one haul have exceeded the percentages laid down in paragraph 1 a) and b) the vessel must immediately move a minimum of 10 nautical miles from any position of the previous tow and throughout the next tow keep a minimum distance of 10 nautical miles from any position of the previous tow. If after moving, the next haul exceeds these by-catch limits the vessel must leave the Division and not return for at least 60 hours.
  - b) In the event that total by-catches of all ground fish species subject to quota in any haul in the shrimp fishery exceed 5% by weight in Division 3M or 2.5% by weight in Division 3L, the vessel must move a minimum of 10 nautical miles from any position of the previous tow and throughout the next tow keep a minimum distance of 10 nautical miles from any position of the previous tow. If after moving, the next haul exceeds these by-catch limits the vessel must leave the Division and not return for at least 60 hours.
  - c) The percentage of by-catch authorized in any one haul is calculated as the percentage, by weight, for each species of the total catch in that haul.
- 3. Directed fishery and by-catch
  - a) Masters shall not conduct directed fisheries for species for which by-catch limits apply. A directed fishery for a species shall be deemed to have been conducted when that species comprises the largest percentage by weight of the total catch in any one haul.

- b) However, when a vessel is conducting a directed fishery for skate with a legal mesh size appropriate for that fishery, the first time that, in a haul, catches of species for which by-catch limits comprise the largest percentage, by weight of the total catch, they shall be considered as incidental. In this event the vessel shall immediately change position in accordance with the provisions of paragraph 2a) and b).
- c) Following an absence from a Division of at least 60 hours in accordance with the provisions of paragraphs 2a) and b) masters shall undertake a trial tow the duration of which shall not exceed 3 hours. By way of derogation from paragraph a), if in a haul from such a trial tow catches of species for which by-catch limits comprise the largest percentage, by weight of the total catch, it shall not be considered as a directed fishery. In this event the vessel shall immediately change position in accordance with the provisions of paragraph 2a) and b).

#### **Article 12 - Gear Requirements**

- 1. Minimum authorized mesh sizes shall be as follows:
  - a) 40 mm for shrimps and prawns;
  - b) 60 mm for short finned squid (Illex);
  - c) 280 mm in the codend and 220 mm in all other parts of the trawl for skate;
  - d) 130 mm for groundfish;
  - e) 100 mm for pelagic Sebastes mentella (oceanic redfish) in Subarea 2 and Divisions 1F and 3K; and
  - f) 90 mm for redfish in the fishery using mid-water trawls in Division 30.
- 2. Meshes shall be measured in accordance with Annex XIV.
- 3. Vessels conducting a directed fishery for species other than those identified in paragraph 1 are however permitted to take regulated species with nets having a mesh size less than specified in paragraph 1, provided that the by-catch requirements in Article 11, paragraph 1a) are complied with.
- 4. Vessels which fish in areas outside the Regulatory Area may retain on board nets with a mesh size smaller than that prescribed in paragraph 1, provided that these nets are securely lashed and stowed and are not available for immediate use.
- 5. Strengthening ropes, splitting straps and codend floats may be used on trawls, as long as these attachments do not in any way restrict the authorized mesh or obstruct the mesh opening.
- 6. Vessels shall not use any means or device which would obstruct the meshes or diminish the size of the meshes. However, vessels may attach devices described in Annex XV to the upperside of the codend in such a manner that they will not obstruct the meshes of the codend inclusive of any lengthener(s). In addition, canvas, netting or other material may be attached to the underside of the codend of a net to reduce and prevent damage.
- 7. Vessels fishing for shrimp in Divisions 3L or 3M shall use sorting grids or grates with a maximum bar spacing of 22 mm. Vessels fishing for shrimp in Division 3L shall also be equipped with toggle chains of a minimum 72 cm in length, as described in Annex XXI.

#### Article 13 - Minimum Fish Size Requirements

- 1. Vessels shall not retain on board any fish of a species for which minimum fish size requirements apply in accordance with Annex III. If the amount of undersized fish in any one haul exceeds 10% by number, the vessel shall immediately move a minimum 5 nautical miles from any position of the previous haul.
- 2. Undersized fish shall not be processed, transhipped, landed, transported, stored, displayed or offered for sale, but shall be returned immediately to the sea. Any processed fish for which minimum fish size requirements apply which is below a length equivalent in Annex III shall be deemed to originate from fish that is below the minimum fish size.
- 3. Notwithstanding paragraphs 1 and 2, Canadian vessels shall abide by their equivalent national regulations, which require landing of all catches.

#### **Article 14 - Area and Time Restrictions**

1. Fishing for shrimp is prohibited between 00.01GMT on the first date and 24.00 GMT on the last date of the following periods:

Area	Fishing is prohibited	
3M*	1 June – 31 December	
3L*	1 April – 30 June	

\*as defined by Article 14.2 and 14.3

- 2. All fishing for shrimp in Division 3L shall take place in depths greater than 200 meters and shall be limited at any one time to one vessel per each flag state Contracting Party's allocation. The fishery in the Regulatory Area shall be restricted to an area east of a line bound by the following co-ordinates: 46°00'N/47°53'W, 46°40'N/47°20'W, 47°19'N/47°43'W.
- 3. The closed area in Division 3M is defined by figure 1(2):

(1) Point No.	Latitude	Longitude	(2) Point No.	Latitude	Longitude
1	47°20'0	46°40'0	1 (same as no.7)	47°55'0	45°00'0
2	47°20'0	46°30'0	2	47°30'0	44°15'0
3	46°00'0	46°30'0	3	46°55'0	44°15'0
4	46°00'0	46°40'0	4	46°35'0	44°30'0
			5	46°35'0	45°40'0
			6	47°30'0	45°40'0
			7 (same as no. 1)	47°55'0	45°00'0

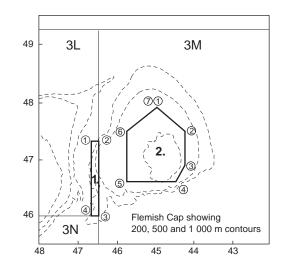


Figure 1. Geographic coordinates of areas in 3L (1) and 3M (2) referred to in Articles 5, 6, and 14.

4. Fishing for squid is prohibited between 00.01GMT on the first date and 24.00 GMT on the last date of the following periods:

Area	Fishing is prohibited
3 + 4	1. January – 30. June

5. As of January 1, 2007, and until December 31, 2010, the following areas shall be closed to all fishing activities involving demersal fishing gears. The closed areas are defined by connecting the following coordinates (in numerical order and back to coordinate 1).

Area	Coordinate 1	Coordinate 2	Coordinate 3	Coordinate 4
Orphan Knoll	50°00'30''N	51°00'30"N	51°00'30"N	50°00'30"N
	45°00'30"W	45°00'30"W	47°00'30"W	47°00'30"W
Corner	35°00'00"N	36°00'00"N	36°00'00"N	35°00'00"N
Seamounts	48°00'00"W	48°00'00''W	52°00'00''W	52°00'00"W
Newfoundland	43°29'00''N	44°00'00"N	44°00'00''N	43°29'00''N
Seamounts	43°20'00"W	43°20'00''W	46°40'00"W	46°40'00"W
New England	35°00'00''N	39°00'00''N	39°00'00"N	35°00'00"N
Seamounts	57°00'00''W	57°00'00''W	64°00'00"W	64°00'00"W

- 6. At the 2007 Annual Meeting, the Fisheries Commission shall consider providing access to a small scale and restricted exploratory fishery, effective January 1, 2008, not to exceed 20% of the fishable area of each seamount. These representative areas that may be fished on each seamount will be recommended by the Scientific Council based on existing survey and commercial data from these seamount areas. Scientific Council is requested to provide the Fisheries Commission, at the 2007 Annual Meeting, recommendations on: 1) areas that could be fished on each seamount and, 2) a protocol for the collection of the data required to assess these seamounts, with a view to future recommendations on management measures for these areas.
- 7. Contracting Parties shall provide the Executive Secretary, in advance of the June 2007 Scientific Council meeting, with all existing data from survey and commercial fisheries that have taken place in these seamount areas. The Executive Secretary will forward this information to the Scientific Council for its review in making the above noted recommendations to the Fisheries Commission.
- 8. Vessels may only fish in the defined areas in accordance with the protocol established by the Scientific Council and adopted by the Fisheries Commission. In addition to the protocol, vessels fishing in the areas defined in paragraph 5, shall have a scientific observer onboard.
- 9. If vessels fishing in the areas defined in paragraph 5 encounter hard corals, notification of the location of the coral area is to be provided to the Executive Secretary which will implement an immediate temporary closure of that area to all Contracting Parties pending a Fisheries Commission decision at the next Annual Meeting.
- 10. The measures referred to in paragraphs 5-9 shall be reviewed in 2010 by the Fisheries Commission, based on the advice from the Scientific Council, and a decision shall be taken on future management measures which may include extending the application of these measures for an additional period or making the closure(s) permanent.

#### **Article 15 – Coral Protection Zone**

1. As of January 1, 2008, and until December 31, 2012, the following area in Division 3O shall be closed to all fishing activity involving bottom contact gear. The closed area is defined by connecting the following coordinates (in numerical order and back to coordinate 1).

Point No.	Latitude	Longitude
1	42°53'00"N	51° 00' 00''W
2	42°52'04''N	51° 31' 44"W
3	43°24'13"N	51° 58' 12''W
4	43°24'20"N	51° 58' 18"W
5	43°39'38''N	52° 13' 10"W
6	43°40'59"N	52° 27' 52''W
7	43°56'19"N	52° 39' 48''W
8	44°04'53"N	52° 58' 12''W
9	44°18'38"N	53° 06' 00''W
10	44°18'36''N	53° 24' 07''W
11	44°49'59"N	54° 30' 00''W
12	44°29'55"N	54° 30' 00''W
13	43°26'59"N	52° 55' 59"W
14	42°48'00"N	51° 41' 06"W
15	42°33'02''N	51° 00' 00''W

2. Contracting Parties shall provide the Executive Secretary, in advance of the June 2009 Scientific Council meeting, all existing data from surveys and commercial fisheries that have taken place in this area. The Executive Secretary will forward this information to the Scientific Council for its review in determination of a data gathering program for corals.

- 3. The measures referred to in this Article shall be reviewed in 2012 by the Fisheries Commission, based on the advice from the Scientific Council and a decision shall be taken on future management measures.
- 4. Contracting Parties shall establish/incorporate a coral monitoring program into government and/or industry research programs.

#### Article 16 - Conservation and Management of Sharks

- 1. Contracting Parties shall report data for all catches of sharks, in accordance with the data reporting procedures laid down in Chapter III, including available historical data.
- 2. Contracting Parties shall ensure that fishing vessels fully utilize their entire catches of sharks. Full utilization is defined as retention by the fishing vessel of all parts of the shark excepting head, guts and skins, to the point of first landing.
- 3. Contracting Parties shall require their vessels not to have onboard shark fins that total more than 5% of the weight of sharks onboard, up to the first point of landing.

Contracting Parties that currently do not require fins and carcasses to be offloaded together at the point of first landing shall take the necessary measures to ensure compliance with the 5% ratio through certification, monitoring by an observer, or other appropriate measures.

- 4. The ratio of fin-to-body weight of sharks described in paragraph 3 shall be reviewed by the Scientific Council and reported back to the Commission in 2006 for revision, if necessary.
- 5. Fishing vessels are prohibited from retaining on board, transhipping or landing any fins harvested in contravention of these provisions.
- 6. In fisheries that are not directed at sharks, Contracting Parties shall encourage the release of live sharks, especially juveniles, to the extent possible, that are caught as by-catches and are not used for food and/or subsistence.
- 7. Contracting Parties shall, where possible, undertake research to identify ways to make fishing gears more selective.
- 8. Contracting Parties shall when possible conduct research to identify shark nursery areas.

## **Chapter Ibis**

#### BOTTOM FISHERIES IN THE NAFO REGULATORY AREA

#### Article 1 – Purpose and definitions

- 1. The purpose of this chapter is to ensure the implementation by NAFO of effective measures to prevent significant adverse impacts of bottom fishing activities on vulnerable marine ecosystems known to occur or likely to occur in the Regulatory Area based on the best available scientific information. For the purposes of this Chapter, NAFO will take into account the guidance provided by the FAO in the framework of the Code of Conduct for Responsible Fisheries and any other internationally agreed standards, as appropriate.
- 2. The term 'bottom fishing activities' means bottom fishing activities where the fishing gear is likely to contact the seafloor during the normal course of fishing operations.
- 3. The term "existing bottom fishing areas" initially means areas where VMS data and/or other available geo-reference data indicating bottom fishing activities have been conducted at least in two years within a reference period of 1987 to 2007. This shall be revised regularly in accordance with Article 2.4.
- 4. The term "new bottom fishing areas" means all other areas within the Regulatory Area which are not defined as existing bottom fishing areas, including waters deeper than 2000 metres.

#### Article 2 - Identification of existing bottom fishing areas (footprint)

- 1. In 2008, NAFO shall proceed to map existing bottom fishing areas within the Regulatory Area for bottom fishing activities. Mapping of trawling activity shall be given priority.
- 2. Contracting Parties with vessels involved in bottom fishing activities in the period of 1987-2007 shall, for the purpose of paragraph 1, submit during 2008 comprehensive maps of existing fishing areas to the Executive Secretary. Maps shall be based on VMS data and/or other available geo-reference data and expressed in as precise spatial and temporal resolution as possible. Contracting Parties may, in the future, consider the possibility of refining these maps on the basis of haul by haul information, if available.

- 3. The Executive Secretary shall compile maps submitted by Contracting Parties pursuant to paragraph 2. The Executive Secretary shall on that basis, as well as on any data available to it, produce a comprehensive map of existing fishing areas. The Executive Secretary shall forward this map to the Scientific Council for review and comment at its meeting in September 2008 and thereafter to the Fisheries Commission.
- 4. The comprehensive map of existing bottom fishing areas referred to in paragraph 3 shall be revised regularly to incorporate any new relevant information.

#### Article 3 - Bottom fishing activities in new fishing areas

- 1. From 1 January 2009, all bottom fishing activities in new fishing areas or with bottom gear not previously used in the area concerned, shall be considered as exploratory fisheries and shall be conducted in accordance with an exploratory fisheries protocol to be adopted by the Fisheries Commission in 2008.
- 2. The exploratory bottom fishing shall be subject to the assessment procedure set forth in Article 4, with the understanding that particular care will be taken in the evaluation of risks of the significant adverse impact on vulnerable marine ecosystems, in line with the precautionary approach.
- 3. Contracting Parties shall communicate the exploratory fisheries protocol referred to in paragraph 1 to the Executive Secretary for forwarding to the Scientific Council for review and to all Contracting Parties for information, together with the information or preliminary impact assessment referred to in Article 4, paragraph 3 (i), below.
- 4. Contracting Parties shall provide promptly a report of the results of such activities to the Executive Secretary for circulation to the Scientific Council and all Contracting Parties.
- 5. Prior to commencing new bottom fishing activities based upon the results of exploratory fisheries conducted in the prior two years, the Fisheries Commission shall review the assessments undertaken in accordance with Article 4 below and the results of the fishing protocols implemented by the participating fleets, and shall:
  - i. establish conservation and management measures to prevent significant adverse impacts on vulnerable marine ecosystems from individual fishing activities and to ensure the long-term sustainability of deep sea fish stocks, or
  - ii. not authorize these fishing activities to proceed.
- 6. Contracting Parties shall ensure that vessels flying their flag conducting exploratory fisheries are equipped with a satellite monitoring device and have an observer on board.

#### Article 4 - Assessment of bottom fishing

- 1. The Scientific Council, with the co-operation of Contracting Parties, shall identify, on the basis of best available scientific information, vulnerable marine ecosystems in the Regulatory Area and map sites where these vulnerable marine ecosystem are known to occur or likely to occur and provide such data and information to the Executive Secretary for circulation to all Contracting Parties
- 2. Proposed bottom fishing activities in the Regulatory Area for 2009 shall be subject to assessment by the Scientific Council in 2008, based on the best available scientific information, to determine if such activities, taking account of the history of bottom fishing in the areas proposed, would have significant adverse impacts on vulnerable marine ecosystems.
- 3. Thereafter, assessments shall follow the procedures below:
  - i. Each Contracting Party proposing to participate in bottom fishing shall submit to the Executive Secretary information and an initial assessment, where possible, of the known and anticipated impacts of its bottom fishing activities on vulnerable marine ecosystems, in advance of the next meeting of the Scientific Council. These submissions shall also include the mitigation measures proposed by the Contracting Party to prevent such impacts. The Executive Secretary shall promptly forward these submissions to the Scientific Council and the Fisheries Commission.
  - ii. The submission of such information shall be carried out in accordance with guidance developed by the Scientific Council, or, in the absence of such guidance, to the best of the Contracting Party's ability.
  - iii. The Scientific Council shall undertake an assessment, according to procedures and standards it develops, and provide advice to the Fisheries Commission as to whether the proposed bottom fishing activity would have significant adverse impacts on vulnerable marine ecosystems and, if so, whether mitigation measures would prevent such impacts. The Scientific Council may use in its assessment additional information available to it, including information from other fisheries in the region or similar fisheries elsewhere.
- 4. The *ad hoc* Working Group of managers and scientists on VMEs, the terms of reference of which are attached, shall examine the advice of the Scientific Council and shall make recommendations to the Fisheries Commission in accordance with its mandate.

- 5. The Fisheries Commission shall, taking account of advice and recommendations provided by the Scientific Council and the *ad hoc* Working Group of scientists and managers, concerning bottom fishing activities, including data and information arising from reports pursuant to Article 5 adopt conservation and management measures to prevent significant adverse impacts on vulnerable marine ecosystems, that may include:
  - (a) allowing, prohibiting or restricting bottom fishing activities;
  - (b) requiring specific mitigation measures for bottom fishing activities;
  - (c) allowing, prohibiting or restricting bottom fishing with certain gear types, or changes in gear design and/or deployment; and/or
  - (d) any other relevant requirements or restrictions to prevent significant adverse impacts to vulnerable marine ecosystems.
- 6. Fisheries Commission will periodically ask Scientific Council and the ad hoc working group of managers and scientists on vulnerable marine ecosystems to provide advice to Fisheries Commission on the timing and requirement for assessment of a previously assessed bottom fishery.

#### Article 5 - Encounters with vulnerable marine ecosystems

Contracting Parties shall require that vessels flying their flag cease bottom fishing activities in any site in the Regulatory Area where, in the course of fishing operations, evidence of vulnerable marine ecosystems is encountered, and report the encounter, including the location, and the type of ecosystem in question, to the Executive Secretary so that appropriate measures can be adopted in respect of the relevant site. Such sites will then be treated in accordance with Article 4, paragraph 5.

The *ad hoc* Working Group of managers and scientists shall develop, during 2008, operational procedures relating to these encounters, in accordance with its mandate.

#### **Article 6 - Review**

The provisions of this chapter shall be reviewed by the Fisheries Commission at its Annual Meeting in 2011. The Commission shall biannually thereafter examine the effectiveness of these provisions in protecting vulnerable marine ecosystems from significant adverse impacts.

## **Chapter II**

#### **CONTROL MEASURES**

#### Article 17 - Authorization to Fish

Each Contracting Party shall:

- 1. authorize the use of fishing vessels flying its flag for fishing activities under Article 1 only where it is able to exercise effectively its responsibilities in respect of such vessels;
- 2. ensure that only authorized fishing vessels flying its flag conduct fishing activities under Article 1;
- 3. ensure that fishing vessels flying its flag comply with applicable measures adopted under the NAFO Convention.
- 4. undertake to manage the number of authorized fishing vessels and their fishing effort commensurate to the fishing opportunities available to that Contracting Party in the Regulatory Area.

#### **Article 18 - Chartering Arrangements**

- 1. A Contracting Party may utilize partly or wholly quota and fishing days allocated to that Party under Annex I by way of a chartering arrangement with a fishing vessel flying the flag of another Contracting Party and notified in accordance with Article 19. Such chartering arrangement must be subject to the consent of the flag State Contracting Party.
- 2. The chartering Contracting Party shall limit such chartering arrangements to one fishing vessel per flag state of the chartering Contracting Party per year and for a limited duration not exceeding 6 months. The chartering arrangements may be suspended and resumed at a later date during the same year for the same vessel provided that the cumulative time of the charter arrangement does not exceed six months.

- 3. For the purpose of this Article the chartering Contracting Party means the Contracting Party to which the quota and fishing days have been allocated pursuant to Annex 1. The flag state Contracting Party means the Contracting Party in which the chartered vessel is registered.
- 4. Chartering arrangements involving vessels identified as having been involved in IUU fishing activities pursuant to Chapter VI shall not be permitted.
- 5. The relevant flag State Contracting Party is responsible for ensuring that the vessel complies with the requirements of these Conservation and Enforcement Measures. This does not nullify the obligations under Chapter I of the chartering Contracting Party to which the quota and fishing days have been allocated originally.
- 6. When operating under chartering arrangements, the chartered vessels shall not be authorized at the same time to utilize the quota or fishing days of the flag State Contracting Party. The vessel shall not be authorized to fish under more than one chartering arrangement at the same time. Any transhipment at sea shall be previously authorized by the chartering flag state Contracting Party and shall be carried out under the supervision of an observer on board.
- 7. Chartering Contracting Parties intending to have recourse to such chartering arrangements shall notify prior to commencement of the chartering arrangement the following information to the Executive Secretary:
  - a) the name and registration of the chartered vessel and the relevant flag Contracting Party;
  - b) previous name(s) and flag state(s) of the vessel, if any;
  - c) the name and address of the owner(s) and operators of the vessel;
  - d) a copy of the chartering and the fishing licence issued by the chartering Contracting Party;
  - e) the fishing possibilities concerned;
  - f) the date as from which the vessel is authorized to commence fishing on these fishing possibilities; and
  - g) the duration of the chartering arrangement.
- 8. The relevant flag State Contracting Party shall notify in writing its consent to the Executive Secretary.
- 9. The Executive Secretary shall verify upon receipt of all required documentation that the chartering arrangements fulfill the conditions referred to in paragraphs 2 and 4. The Executive Secretary shall then circulate this documentation without delay to Contracting Parties, indicating the date at which the chartering arrangement becomes effective.
- 10. Both the chartering Contracting Party and the flag State Contracting Party shall inform the Executive Secretary of the termination of the chartering arrangement as well as its suspension and resumption if appropriate, and the beginning and ending of fishing operations under it.
- 11. All catches and by-catches from notified chartering arrangements shall be recorded by the relevant chartering and flag State Contracting Party separate from other national catch data recorded pursuant to Article 23. They shall be reported to the Contracting Party to which the fishing possibilities have been allocated and to the Executive Secretary, separately from other national catch data pursuant to Article 24. The Executive Secretary shall add these catches to the catch statistics of the Contracting Party to which the fishing possibilities were originally allocated.
- 12. The chartering Contracting Party shall report to the Executive Secretary by 1 July each year, and for the previous calendar year, all relevant information concerning the implementation of chartering arrangements notified under this Article, including information on catches taken and fishing effort deployed by the chartered vessel.
- 13. The Executive Secretary shall by 15 August each year submit a report to the Fisheries Commission providing an overview of chartering arrangements and their compliance with the provisions of this Article. The Fisheries Commission shall, on the basis of this report, review compliance with the provisions of this Article at each Annual Meeting.

#### Article 19 - Vessel Register

- The Executive Secretary shall establish and maintain a register of all fishing vessels of more than 50 gross tons authorized to fish in the Regulatory Area. Fishing vessels not entered into this register are deemed not to be authorized to fish in the Regulatory Area. Contracting Parties shall by 1 January 2004 notify the list vessels which are authorized to operate in the Regulatory Area. The notification shall be made in a electronic form and in accordance with the format prescribed in Annex IV, Section A.
- 2. Vessels subject to bare boat chartering shall be notified to the Executive Secretary by the flag Contracting Party at the latest one month prior to the departure of the vessel from its home port. The notification shall be made in a electronic form and in accordance with the format prescribed in Annex IV, Section A. Each Contracting Party shall notify the Executive Secretary of any modification to this information within 30 days of the modification.

- 3. Contracting Parties shall notify the Executive Secretary prior to the commencement of a fishery research period of all research vessels authorized to conduct research activities in the Regulatory Area. The notification shall be made in an electronic form and in accordance with the format prescribed in Annex IV, Section B.
- 4. For vessels which are temporarily employed in research only, Contracting Parties shall immediately inform the Executive Secretary when the research activities are concluded. The information transmitted to the Executive Secretary shall be available in the English language aboard the vessel, either in the form of a plan of research or as a copy of the communication to the Executive Secretary.
- 5. If any changes are made to the plan or period for such vessels referred to in paragraph 4, the revised information shall be given to the Executive Secretary not less than seven days before the effective date of the changes. A record of any changes shall be kept aboard the vessel.
- 6. Contracting Parties shall promptly notify, after the establishment of the initial register, the Executive Secretary of any addition to, any deletion from and/or any modification of the register at any time such changes occur.
- 7. The Executive Secretary shall promptly make the register available to all Contracting Parties in a systematic fashion and in accordance with applicable confidentiality requirements. The Executive Secretary shall delete vessels in the register which have not been active in the Regulatory Area for two consecutive years.

#### **Article 20 - Vessel Requirements**

- 1. Fishing vessels shall be marked in such a way that they can be readily identified in accordance with internationally accepted standards, such as the FAO Standard Specifications for the Marking and Identification of Fishing Vessels.
- 2. Fishing vessels over 10 metres in length shall carry on board documents issued by the competent authority of the State in which it is registered showing at least the elements referred to in Annex VII.
- 3. Fishing vessels over 17 metres in length which freeze or salt fish shall keep on board up-to-date drawings or descriptions of their fish rooms, including an indication of their storage capacity in cubic metres.
- 4. Any modification to the documents referred to in paragraphs 2 and 3 shall be certified by the competent authority of the State in which the vessel is registered and clearly explained.

#### Article 21 - Marking of Gear

- 1. Gear used by fishing vessels shall be marked in accordance with international standards, in particular the Convention on conduct of Fishing operations in the North Atlantic signed in London on 1 June 1967.
- 2. Marker buoys and similar objects floating on the surface and intended to indicate the location of fixed fishing gear shall display the registration number of the fishing vessels to which they belong.

#### **Article 22 - Product Labelling Requirements**

1. When processed all fish harvested in the Regulatory Area shall be labelled in such a way that each species, product category and date of capture is identifiable. It shall also be clearly marked as having been caught in the Regulatory Area. Furthermore, all shrimp harvested in Division 3L and 3M and all Greenland halibut harvested in Subarea 2 and Divisions 3KLMNO shall be marked accordingly with the stock area.

# **Chapter III**

#### MONITORING OF FISHERIES

#### Article 23 - Recording of Catch and Stowage

- 1. Fishing vessels shall, on entering the Regulatory Area, have a record in its fishing logbook of the amount of each species of fish retained on board.
- 2. Fishing vessels shall record their catches on a daily basis. All logbook entries listed in Annex VIII shall be completed in accordance with its instructions using the codes specified therein.

- 3. The records referred to in paragraphs 1 and 2 shall correspond to the smallest geographical area for which a quota has been allocated, show the disposition of the catch and include any fish off-loaded while the vessel is operating in the Regulatory Area. The records shall be retained aboard the vessel for a period of at least twelve months.
- 4. Fishing vessels shall record their cumulative production by species in a production logbook. It shall be updated every day for the preceding day reckoned from 0000 hrs (UTC) until 2400 hrs (UTC). The production logbook shall be kept on board until the vessel has been unloaded completely.
- 5. Taking into account consideration for the legitimate safety and navigational responsibilities of the master of the vessel, the following shall apply:
  - a) All catches taken inside the NAFO Convention Area shall be stowed separately from all catches taken outside the area. They shall be kept clearly separate, for example with plastic, plywood or netting.
  - b) Catches of the same species may be stowed in more than one part of the hold but the location where it is stowed shall be clearly represented in the stowage plan referred to in paragraph 6.
- 6. Fishing vessels shall keep a stowage plan that shows the location of the different species in the holds as well as the quantities of such species on board in product weight stated in kilograms. In the case of shrimp, vessels shall keep a stowage plan that specifies the location of shrimp taken in Division 3L and specifies the location of shrimp taken in Division 3L and specifies the location of shrimp taken in Division, on board in product weight stated in kilograms. The stowage plan shall be updated every day for the preceding day reckoned from 0000 hrs (UTC) until 2400 hrs (UTC). The stowage plan shall be kept on board until the vessel has been unloaded completely.

#### Article 24 - Reporting of Catch and Fishing Effort

- 1. Each Contracting Party shall report its provisional monthly catches by species and stock area, as well as provisional monthly fishing days in the shrimp fishery, whether or not that Party has quota allocations for the stocks from which catches were obtained. These reports shall be sent to the Executive Secretary within 30 days of the end of the calendar month in which the catches were made.
- 2. The Executive Secretary shall, within 10 days following the monthly deadlines for receipt of the provisional catch statistics, collate the information received and circulate it together with aggregate catch statistics by stock area to Contracting Parties.
- 3. Contracting Parties whose vessels are fishing on an "Others" quota in accordance with Article 3 paragraph 3 shall report to the Executive Secretary, at 48-hour intervals, the catches taken by their vessels on such quotas.
- 4. Contracting Parties shall daily notify the Executive Secretary of shrimp catches taken by its vessels in Division 3L. The Executive Secretary shall forward this information to Contracting Parties with an inspection presence.

#### Article 25 - Vessel Monitoring System (VMS)

- 1. In order to improve and maintain compliance with the Conservation and Enforcement Measures for their vessels fishing in the Regulatory Area, fishing vessels operating in the Regulatory Area shall be equipped with a satellite monitoring device allowing the continuous reporting of their position by the Contracting Party. The satellite monitoring device shall ensure the automatic communication at least once every two hours to a land-based fisheries monitoring centre of the flag state (hereafter referred to as FMC) of data relating to:
  - a) the vessel identification;
  - b) the most recent geographical position of the vessel (longitude, latitude) with a position error which shall be less than 500 metres, with a confidence interval of 99%; and
  - c) the date and time of the fixing of the said position of the vessel.

The first transmitted position report in the Regulatory Area detected by the FMC of the Contracting Party shall be identified as "ENT". All subsequent position reports shall be identified as "POS" except the first position report detected outside the Regulatory Area which shall be identified as "EXI".

If a Contracting Party so requests, the Secretariat shall confirm receipt of all electronic reports using a return message identified as "RET".

2. Each Contracting Party shall take the necessary measures to ensure that its FMC receives these data. The FMC of each Contracting Party shall be equipped with computer hardware and software enabling automatic data processing and electronic data transmission. Each Contracting Party shall provide for back-up and recovery procedures in case of system failures and shall take the necessary measures to ensure that the data received from its fishing vessels are recorded in computer readable form for a period of three years.

- 3. The masters of fishing vessels shall ensure that the satellite monitoring devices are at all times fully operational and that the information in paragraph 1 is transmitted to the FMC. In the event of a technical failure or non-operation of the satellite monitoring device fitted on board a fishing vessel, the device shall be repaired or replaced within one month. After this period, the master of a fishing vessel shall not be authorized to commence a fishing trip with a defective satellite monitoring device. Where a device stops functioning and a fishing trip lasts more than one month, the repair or the replacement has to take place as soon as the vessel enters a port and the fishing vessel shall not be authorized to continue or commence a fishing trip without the satellite monitoring device having been repaired or replaced.
- 4. Contracting Parties shall take the necessary measures to ensure that the master or the owner of the vessel or their representative is informed when the satellite tracking device fitted on board a vessel flying their flag appears to be defective or non-functioning.
- 5. Fishing vessels with a defective satellite monitoring device shall communicate, at least every 6 hours, reports containing the information in paragraph 1 to the FMC, by other means of communication (email, radio, facsimile or telex).
- 6. Contracting Parties shall communicate reports and messages pursuant to paragraphs 1 and 5 to the Executive Secretary as soon as possible, but not later than 24 hours after receipt of those reports and messages. If the Contracting Party so desires, its fishing vessels shall communicate reports (by satellite, email, radio, facsimile or telex) to the Executive Secretary. When the Executive Secretary has not received two consecutive position reports in accordance with paragraphs 1 and 5 and the vessel concerned has not reported that it has left the Regulatory Area the Executive Secretary shall automatically notify the FMC of the flag Contracting Party.
- 7. Contracting Parties shall ensure that the reports and messages transmitted between the Contracting Party and the Executive Secretary or between its fishing vessels and the Executive Secretary, shall be in accordance with the data exchange format set out in Annex IX and further described in Annex XXII.
- 8. The Executive Secretary shall make available as soon as possible the information received under paragraph 6 to other Contracting Parties with an inspection presence in the Regulatory Area. All reports and messages shall be treated in a confidential manner.

The Executive Secretary shall make VMS data available in a summary form to the Scientific Council following specific requests from the Fisheries Commission to the Scientific Council to determine fishing effort on and around vulnerable habitats and for any other purpose.

- 9. When an inspector observes a fishing vessel in the Regulatory Area and has not received data in accordance with paragraphs 1 or 5 he/she shall inform the master of the vessel and the Executive Secretary, who shall immediately inform the flag Contracting Party of the vessel.
- 10. Contracting Parties shall notify any changes of the name, address, telephone, telex, email and facsimile numbers of their competent authorities to the Executive Secretary without delay.
- 11. Subject to any other arrangements between Contracting Parties, each Contracting Party shall pay all costs associated with this system.
- 12. The elements of the VMS program are subject to review and revision, as appropriate, for application in 2004 and subsequent years.

#### **Article 26 - Communication of Catches**

- 1. Fishing vessels shall communicate electronically via the FMC to the Secretariat the following reports:
  - a) catch on entry into the Regulatory Area. This report shall be made at least six (6) hours in advance of the vessel's entry and shall include the date, time, geographical position of the vessel, total round weight by species (3 alpha codes) on board in kilograms (rounded to the nearest 100 kilograms) and directed species. This report shall be identified as COE;
  - b) catch on exit from the Regulatory Area. This report shall be at least six (6) hours in advance of the vessel's exit and shall include the date, time, geographical position of the vessel and catch in round weight taken and retained in the Regulatory Area by species (3 alpha codes) in kg (rounded to nearest 100 kilograms). This report shall be identified as COX;
  - c) catch prior to entry and exit from 3L. These reports shall be made by vessels that fish shrimp in Division 3L and shall be sent one hour prior to crossing the boundary of Division 3L indicating catches onboard since last communication of catches by Division and species (3 alpha code) in kg (rounded to nearest 100 kilograms). This report shall be identified as CAT.
  - d) each transhipment in the Regulatory Area. Concerning donor vessels this report shall be made at least twenty-four (24) hours in advance and concerning receiving vessels this report shall be made not later than one (1) hour after and shall include the date, time, geographical position of the transhipment and total round weight by species (3 alpha codes) to be off-loaded or which have been on-loaded in kilograms (rounded to the nearest 100 kilograms) and the call sign of vessels transhipped to or from respectively. This report shall be identified as TRA;

The receiving vessel shall report the total catch onboard and the total weight to be landed, the name of port and the time of landing at least twenty-four (24) hours in advance of any landing. This report shall be identified as POR;

- e) The total quantity of species reported under a), b) and d) for which the total round weight by species is less than one ton may be reported under the 3 alpha code "MZZ" (marine fish not specified).
- 2. Competent authorities of each Contracting Party shall automatically transmit the information referred to in paragraph 1 to the Executive Secretary. The Executive Secretary shall transmit the information to other Contracting Parties with an inspection presence in the Regulatory Area as soon as possible and shall ensure that all such transmissions are numbered sequentially for each Contracting Party. The port of landing report shall in addition be made available without delay to the Flag state of the vessel sending the report and to all Contracting Parties. These reports are to be treated in accordance with Annex XIX.

If a Contracting Party so requests, the Secretariat shall confirm receipt of all electronic reports using a return message identified as "RET" according to the data exchange format in Annex XXII D.2.

3. Contracting Parties shall ensure that the reports and messages transmitted between the Contracting Party and the Executive Secretary or between its fishing vessels and the Executive Secretary, shall be in accordance with the data exchange format set out in Annex X and further described in Annex XXII.

Report:	Code:	Remarks:				
Catch on Entry	COE	6 hours in advance of the vessels entry into the				
		Regulatory Area.				
Entry	ENT	The first position report from a vessel detected				
		to be inside the Regulatory Area.				
Position	POS	Position report every 2 hours				
Catch	CAT	Reporting of catches prior to crossing				
		boundaries of Division 3L				
Transhipment	TRA	As relevant				
Port of Landing	POR	Report on catch onboard and weight to be				
		landed				
Catch on Exit	COX	6 hours in advance of the vessels departure				
		from the Regulatory Area				
Exit	EXI	The first position report from a vessel detected				
		to be outside the Regulatory Area				

The sequence of messages under Article 25 and this article shall be as follows:

#### **Article 27 - Observer Program**

- 1. In order to improve and maintain compliance with the Conservation and Enforcement Measures for their vessels fishing in the Regulatory Area, all fishing vessels shall carry at least one observer at all times while fishing in the Regulatory Area. Contracting Parties shall have the primary responsibility to obtain independent and impartial observers and shall take all necessary measures to ensure that observers are able to carry out their duties. Observers are not to perform duties, other than those described in paragraphs 4, 5 and 6 below. Subject to any other arrangements between the relevant Contracting Parties, the salary of an observer shall be covered by the sending Contracting Party.
- 2. In cases where a Contracting Party has not placed an observer on a vessel, any other Contracting Party may, subject to the consent of the Contracting Party of the vessel, place an observer on board until that Contracting Party provides a replacement in accordance with paragraph 1.
- 3. Contracting Parties shall provide to the Executive Secretary a list of the observers they will be placing on their vessels.
- 4. Observers shall:
  - a) monitor a vessel's compliance with the relevant Conservation and Enforcement Measures. In particular they shall:
    - i) record and report upon the fishing activities of the vessel and verify the position of the vessel when engaged in fishing;
    - ii) observe and estimate catches with a view to identifying catch composition and monitoring discards, by-catches and the taking of undersized fish;
    - iii) record the gear type, mesh size and attachments employed by the master; and
    - iv) verify entries made to the logbooks (species composition and quantities, live and processed weight, hail and VMS reports).
  - b) collect catch and effort data for each haul. This data shall include location (latitude/longitude), depth, time of net on the bottom, catch composition and discards; in particular the observer shall collect the data on discards and retained undersized fish as outlined in the protocol developed by the Scientific Council;

- c) carry out such scientific work (for example, collecting samples) as requested by the Fisheries Commission based on the advice of the Scientific Council; and
- d) monitor the functioning of and report upon any interference with the satellite tracking system. In order to better distinguish fishing operations from steaming and to contribute to an a posteriori calibration of the signals registered by the receiving station, the observer shall maintain detailed reports on the daily activity of the vessel.
- 5. When an infringement of the Conservation and Enforcement Measures is identified by an observer, the observer shall, within 24 hours, report it to an inspection vessel using an established code, which shall report it to the Executive Secretary.
- 6. The observer shall within 30 days following completion of an assignment provide a report to the Contracting Party of the vessel and to the Executive Secretary, who shall make the report available to any Contracting Party that so requests. Copies of reports made available to other Contracting Parties shall not include location of catch in latitude and longitude as required under paragraph 4 b), but shall include daily totals of catch by species and division.
- 7. The vessel on which an observer is placed shall provide suitable food and lodging during the observer's deployment. Vessel masters shall ensure that all necessary co-operation is extended to observers in order for them to carry out their duties including providing access, as required, to the retained catch, and catch which is intended to be discarded.
- 8. The elements of the Observer Program are subject to review and revision, as appropriate, for application in 2005 and subsequent years.

# **Chapter IV**

## JOINT INSPECTION AND SURVEILLANCE SCHEME

#### **Article 28 - General Provisions**

- 1. Inspection and surveillance shall be carried out by inspectors of the fishery control services of Contracting Parties following their assignment to the Joint Inspection and Surveillance Scheme (hereinafter "Scheme").
- 2. The competent authorities of Contracting Parties with an inspection/surveillance presence in the Regulatory Area shall provide inspection vessels entering this Area with a list of sightings and boardings, including dates and positions, which have been conducted in the previous ten-day period and other relevant information, as appropriate.
- 3. Inspection vessels operating in the Regulatory Area shall maintain contact, as far as possible on a daily basis, and with due regard to radio security, in order to exchange information on boarding's/sightings or other relevant information and to co-ordinate their activities.
- 4. An inspector visiting a vessel engaged in research shall note the status of the vessel, and shall limit any inspection procedures to those procedures necessary to ascertain that the vessel is not conducting a commercial fishing operation.
- 5. Following notification to the Executive Secretary, and in the case of mutual agreement between the respective Contracting Parties, inspectors assigned by one Party may be placed on board inspection vessels or aircraft of another Party assigned to the scheme.
- 6. Contracting Parties shall aim at ensuring equal treatment between all Contracting Parties with vessels operating in the Regulatory Area through an equitable distribution of inspections. The number of inspections carried out by a Contracting Party on vessels of any other Contracting Party shall, as far as possible, reflect the ratio of the inspected Party's fishing activity to the total fishing activity in the Regulatory Area per quarter. This ratio shall be measured on the basis of, inter alia, the level of catches and vessel days on ground and shall also take into account compliance records. The Executive Secretary shall draw up an annual report on the objectivity in the realisation and distribution of inspections between the Contracting Parties.
- 7. For the purposes of receiving and responding to, without delay, notice of infringements, a Contracting Party with more than 15 fishing vessels operating at any one time in the Regulatory Area shall, during that time:
  - a) have an inspector or other competent authority present in the Regulatory Area; or
  - b) have a competent authority present in a country of a Contracting Party adjacent to the Convention Area.
- 8. The use of arms in relation to the inspection is prohibited and, in particular, the inspectors shall not carry arms. However, the prohibition on carrying or using arms shall not apply to inspections by a Contracting Party of vessels flying its own flag.
- 9. Without compromising their ability to conduct inspections, inspectors shall minimize the interference and inconvenience to the vessel, its activities and catch. Inspectors shall take all appropriate precautions to avoid causing damage to packaging, wrapping, cartons or other containers and to the contents of same in order to ensure, to the extent practicable, that the quality of the catch on board is maintained. Cartons and other containers shall be opened in such a way that will facilitate their prompt resealing, repacking and eventual re-storage.

#### **Article 29 - Notification Requirements**

- 1. Contracting Parties shall notify the Executive Secretary by 1 November each year of the names of the inspectors, inspector trainees and inspection vessels, type of helicopters or other aircraft which they are assigning to this Scheme in accordance with this Article. This notification shall include the name, the radio call sign and communication capacity for the inspection vessels and the call sign for helicopter and aircraft. Modifications to such notifications shall be communicated to the Executive Secretary with two months notice whenever possible.
- 2. Inspection vessels and aircraft shall immediately notify the Executive Secretary, by the most rapid electronic means available, of the date and time of commencing and terminating their duties under the scheme. In each case, these times shall be entered in the aircraft's or ship's log or its equivalent. In cases where notification is not possible or practicable, these entries shall constitute fulfilment of this requirement.
- 3. Contracting Parties shall inform the Executive Secretary by 1 November each year of the provisional plans for participation by its inspectors, vessels, helicopters and other aircraft in inspection and surveillance activities for the following calendar year. The Executive Secretary may make suggestions to Contracting Parties for the co-ordination of their operations, including the number of inspectors and the number of vessels, helicopters and other aircraft carrying inspectors.
- 4. The Executive Secretary shall circulate the substance of the notifications received from any Contracting Party to all Contracting Parties within 15 days of receipt.
- 5. Contracting Parties shall notify the Executive Secretary of the names of the authorities competent to receive immediate notice of infringements and the means by which they may receive and respond to communications.

#### **Article 30 - Inspectors**

- 1. Each inspector or inspector trainee shall carry a document of identity issued by the Executive Secretary in accordance with Annex XVI and produce this document upon boarding a vessel.
- 2. When carrying out their duties under this Scheme, inspectors may not, with respect to vessels under the jurisdiction of other Contracting Parties, enforce laws and regulations related to the zone of the Contracting Party which has assigned them. Inspectors shall carry out their duties in accordance with the rules set out in this Scheme, but they shall remain under the operational control of the authorities of their Contracting Parties and shall be responsible to them.

#### **Article 31 - Surveillance Procedure**

- 1. Surveillance reports shall be based on sightings made by an inspector from an inspection vessel or aircraft assigned to this Scheme.
- 2. When an inspector observes a vessel of a Contracting Party, and where such observation does not correspond with the latest information available to the inspector in accordance with Articles 25 and 26, the inspector shall complete the Surveillance Report Form in Annex XII. The inspector shall take photographs of the vessel which should record the position, date and time the photograph was taken.
- 3. The original of each Surveillance Report and any photographs shall without delay be forwarded by electronic transmission to the Contracting Party of the vessel concerned. A copy of every Surveillance Report and photographs shall also be forwarded to the Executive Secretary.
- 4. Contracting Parties shall, on receipt of a Surveillance Report concerning its vessels, take prompt action to consider the Report and shall, whenever possible, board the vessel concerned and conduct any further investigation necessary to allow it to determine appropriate follow-up action.
- 5. Each Contracting Party shall report the action taken with regard to Surveillance Reports involving its vessels to the Executive Secretary by 1 March each year for the previous calendar year. The Surveillance Reports shall be listed annually until follow-up action is concluded by the Flag State of the vessel concerned. In cases where the follow-up action results in penal action, any penalties imposed shall be described in specific terms.

## **Article 32 - Inspection Procedure**

- 1. No boarding shall be conducted without prior notice being sent to the vessel, including the identity of the inspection platform, whether or not such notice is acknowledged as received. The inspection shall be carried out using the inspection report prescribed in Annex XI.
- 2. When conducting an inspection during daylight hours in conditions of normal visibility, an inspection vessel shall display the pennants depicted in Annex XVII. Boarding vessels shall display one pennant, which may be half-scale.
- 3. The fishing vessel to be boarded shall not be required to stop or manoeuvre when fishing, shooting or hauling. Where an inspection vessel has signalled that an inspection party is about to commence boarding a fishing vessel which has begun or is about to begin

hauling its nets, the master of that fishing vessel shall ensure that the net is not retrieved for a period of 30 minutes after receiving the signal from the inspection vessel.

- 4. An inspection party shall consist of at maximum two inspectors. Vessel conditions permitting, an inspection trainee may accompany the inspection party for training purposes only. In such circumstances, the inspection party shall, upon arrival on board, identify the trainee to the master of the fishing vessel. This trainee shall simply observe the inspection operation conducted by the authorized inspectors and shall in no way interfere with the activities of the fishing vessel.
- 5. Inspectors have the authority to examine all relevant areas, decks and rooms of the fishing vessels, processed and unprocessed catches, nets or other gear, equipment, and any relevant documents which inspectors deem necessary to verify compliance with the Conservation and Enforcement Measures.
- 6. Inspectors shall summarise from logbook records, for the current fishing trip, the vessel's catch in the Regulatory Area by species and by division and shall record this summary in section 14 of the inspection form. The current fishing trip shall not be considered to have ended as long as the vessel has catch on board from the Regulatory Area.
- 7. Contracting Parties may exercise, by letter to the Executive Secretary, the option to have inspectors summarise from logbook records for a twelve month period, instead of the current fishing trip, their vessel's catch in the Regulatory Area by species and by division and record this summary in section 14 of the inspection form.
- 8. Inspectors shall convert production weight recordings in the production logbooks into live weight so that the latter can be verified against the logbook entries which are made in live weight. Inspectors shall be guided by conversion factors established by the master of the vessel.
- 9. The duration of an inspection shall not exceed three hours, or until the net is hauled in and the net and catch are inspected, whichever is longer. This time limitation shall not apply in the case of an infringement.
- 10. In the case of a difference between the recorded catches and the estimates of the inspector of the catch on board the vessel, the inspector may re-check calculations, procedures, the relevant documentation used to determine the catch summaries from the Regulatory Area and the catch on board the vessel. Any such differences shall be duly noted in section 17 of the inspection report. The inspector shall leave the vessel within one hour following the completion of the original inspection.
- 11. The inspection report may be commented upon and shall be signed by all the persons that the form requires. A copy of the report shall be given to the master of the vessel.
- 12. Each Contracting Party shall ensure that its inspection platforms are kept at a safe distance from fishing vessels and that its inspectors respect the provisions of this Scheme as well as any other applicable rules of international law.

#### Article 33 - Obligations of Vessel Masters During Inspection

- 1. The master of a fishing vessel shall:
  - a) facilitate boarding as soon as possible in accordance with good seamanship when given the appropriate signal in the International Code of Signals by a vessel or helicopter carrying an inspector;
  - b) facilitate the work of the inspector, in particular give access to registration documents, drawings or descriptions of their fish rooms, production logbooks or stowage plans and give such assistance as is possible and reasonable and necessary to ascertain that the stowage conforms to the stowage plan, no interference being allowed in the stowage of product or in the technological process on the vessel;
  - c) provide a boarding ladder constructed and used as described in Annex XXIII;
  - d) if a mechanical pilot hoist is provided, ensure that its ancillary equipment are of a type approved by the national administration. It shall be of such design and construction as to ensure that the pilot can be embarked and disembarked in a safe manner including a safe access from the hoist to the deck and vice versa. A pilot ladder complying with the provisions of paragraph 1.c of this article shall be kept on deck adjacent to the hoist and available for immediate use.

#### **Article 34 - Inspection Reports**

- 1. The original of the inspection reports shall be transmitted within 30 days, whenever possible, to the Contracting Party for the inspected vessel.
- 2. In case of an infringement or a difference between recorded catches and the inspector's estimates of the catches on board, a copy of the inspection report with supporting documents, including second photographs taken, shall be transmitted to the Contracting Party for the inspected vessel. This documentation shall be transmitted within 10 days after the inspection vessel returns to port.

- 3. The inspectors shall also within 24 hours transmit to the Contracting Party of the inspected vessel a written statement which shall constitute advance notification of the infringement. This statement shall quote the information entered under points 16, 18 and 20 of the inspection report, cite the relevant measures and describe in detail the basis for issuing the citation for an infringement and the evidence in support of the citation.
- 4. A copy of all documents referred to in paragraphs 1-3 shall be transmitted to the Executive Secretary by the inspecting Contracting Party. The Executive Secretary and the Contracting Parties shall treat this information with the confidentiality required for the protection of individual data.
- 5. Contracting Parties inspecting vessels shall provide notification of a list of vessels inspected on a calendar monthly basis to the Contracting Parties of the vessels inspected. This list shall be transmitted via the Executive Secretary.

#### Article 35 - Procedures to deal with Infringements

- 1. If an inspector observes an infringement of the Conservation and Enforcement Measures, the inspector shall:
  - a) note the infringement in the inspection report, sign the entry and obtain the countersignature of the master;
  - enter and sign a notation in the fishing logbook or other relevant document stating the date, location, and type of infringement found. The inspector may make a copy of any relevant entry in such a document and require the master of the vessel to certify in writing on each page of the copy that it is a true copy of such entry;
  - c) if necessary, document the infringement with photographs of the gear or catch. The inspectors shall in such case give one photograph to the master of the vessel and attach a second photograph to the report sent to the Contracting Party for the inspected vessel.
- 2. The inspector may request that the master remove any part of the fishing gear which appears to the inspector to be contrary to the Conservation and Enforcement Measures. The inspection seal depicted in Annex XVIII shall be affixed securely to any part of the fishing gear which appears to the inspector to have been in contravention, and the inspector shall record the fact in the report. The gear shall be preserved with the seal attached until examined by an inspector or competent authority of the Contracting Party for the inspected vessel who shall determine the subsequent disposition of the gear.

#### **Article 36 - Serious Infringements**

- 1. The following infringements shall be considered serious:
  - a) fishing on an "Others" quota without prior notification to the Executive Secretary, or more than seven working days after the notification by the Executive Secretary that fishing under an "Others" quota for that stock or species was closed (Article 3).
  - b) directed fishing for a stock which is subject to a moratorium or for which fishing is prohibited (Article 11);
  - c) directed fishing for stocks or species after the date on which the Contracting Party for the inspected vessel has notified the Executive Secretary that vessels of that party will cease a directed fishery for those stocks or species (Article 3);
  - d) fishing in a closed area or with gear prohibited in a specific area (Article 14);
  - e) mesh size violations (Article 12);
  - f) fishing without a valid authorization issued by the flag Contracting Party (Article 17);
  - g) mis-recording of catches (Article 23);
  - h) interference with the satellite monitoring system (Article 25);
  - i) catch communication violations (Article 8 and Article 26);
  - j) preventing inspectors or observers from carrying out their duties (Articles 27 and 33);
- 2. If an inspector cites a vessel for having committed a serious infringement as listed in paragraph 1, he shall attempt to notify an inspector of the Contracting Party for the inspected vessel or the authority designated in accordance with Article 28, paragraph 7. The master of the inspected vessel shall if needed provide the use of the vessel's communication equipment and operator for messages to be sent out and received for this purpose.
- 3. The Contracting Party of the vessel shall respond without delay and shall ensure that the vessel concerned is inspected within 72 hours by an inspector authorized by that Contracting Party.
- 4. The inspector shall take all necessary measures to ensure security and continuity of the evidence, including, as appropriate, sealing the vessel's hold for eventual port inspection. At the request of the inspector, a master shall cease all fishing which appears to the inspector to contravene the measures referred to in paragraph 1.

- 5. The inspector is entitled to remain on board the vessel for the period necessary to provide information to the authorized inspector concerning the infringement. During this time, the inspector shall complete the inspection and, within a reasonable period of time, communicate with an inspector or competent authority of the Contracting Party of the inspected vessel. Following the arrival of the Contracting Party inspector, the inspector may remain aboard the inspected vessel while the Contracting Party inspector conducts an inspection, provided that the competent authority of the Contracting Party of the inspected vessel does not require the inspector to leave the vessel.
- 6. As long as the inspector remains aboard, the master may not resume fishing until the inspector is reasonably satisfied, as a result of either the action taken by the vessel's master or the inspector's communication with an inspector or competent authority of the Contracting Party of the inspected vessel, that the infringement will not be repeated. However, in cases where the inspector is unable to communicate with the authority of the Contracting Party of the inspected vessel, the master may resume fishing as soon as the inspector has completed the inspection and secured evidence according to paragraph 4.
- 7. Where justified, the authorities of the Flag State Contracting Party of the vessel concerned shall, where authorized to do so, require the vessel to proceed immediately to a port for a thorough inspection under the authority of the Flag State and in the presence of an inspector from any other Contracting Party which wishes to participate. The master should direct the vessel either to St. John's or Halifax, Canada, Saint-Pierre, France, or its home port, unless another port is designated by the Flag State. If the vessel is not called to port, the Contracting Party must provide due justification in a timely manner to the Executive Secretary who shall make it available on request to any Contracting Party.
- 8. When a vessel is required to proceed to port pursuant to paragraph 7, an inspector from another Contracting Party may board and/or remain on board the vessel as it is proceeding to port, provided that the competent authority of the Contracting Party for the inspected vessel does not require the inspector to leave the vessel.
- 9. When an inspector cites a vessel for having committed a serious infringement as listed in paragraph 1, the inspector shall immediately report this to the Executive Secretary, who shall in turn immediately inform other Contracting Parties with an inspection vessel in the Convention Area.

#### Article 37 – Enhanced Follow-up with regard to certain Serious Infringements

- 1. In addition to the provisions of Article 36 the flag state Contracting Party shall take action under this article where a vessel flying its flag has committed one of the following serious infringements:
  - a) Directed fishing for a stock which is subject to a moratorium or for which fishing is prohibited (Article 11);
  - b) Mis recording of catches (Article 23);

To be considered for follow-up action under this Article the difference between the inspector's estimates of processed catch on board, by species or in total, and the figures recorded in the production logbook shall be 10 tons or 20%, whichever is the greatest, calculated as a percentage of the production logbook figures. In order to calculate the estimate of the catch on board a stowage factor agreed between the inspectors of the inspecting Contracting Party and the Contracting Party of the inspected vessel shall be used.

- c) The repetition of the same serious infringement mentioned in the Article 36 (1) that has been confirmed in accordance with Article 36 paragraph 5 during a 100 day period or within the fishing trip, whichever is shorter.
- 2. The flag state Contracting Party shall ensure that following the inspection referred to in Article 36 (3) the vessel concerned ceases all fishing activities and an investigation into the serious infringement is initiated.
- 3. If no inspector or other person designated by the flag state Contracting Party of the vessel to carry out the investigation as outlined in paragraph 2 is present in the Regulatory Area the flag state Contracting Party shall require the vessel to proceed immediately to a port where the investigation can be initiated.
- 4. When completing the investigation for any serious infringement of mis-recording of catch referred to in paragraph 1 b) the flag state Contracting Party shall ensure that the physical inspection and enumeration of total catch on board, takes place under its authority in port. Such inspection may take place in the presence of an inspector from any another Contracting Party that wishes to participate, subject to the consent of the flag state Contracting Party.
- 5. When a vessel is required to proceed to port pursuant to paragraph 2, 3 or 4, an inspector from another Contracting Party may board and/or remain on board the vessel as it is proceeding to port, provided that the competent authority of the Contracting Party of the inspected vessel does not require the inspector to leave the vessel.

#### **Article 38 - Follow up to Infringements**

- 1. The competent authorities of a Contracting Party notified of an infringement committed by one of its vessels shall investigate immediately and fully this infringement to obtain the evidence required which shall include, where appropriate, the physical inspection of the vessel concerned.
- 2. The competent authorities of the flag state Contracting Party shall take immediate judicial or administrative action in conformity with their national legislation against the nationals responsible for the vessel flying its flag where the measures adopted by NAFO have not been respected.
- 3. The competent authorities of the flag state Contracting Party shall ensure that the proceeding initiated pursuant to paragraph 2 shall be capable, in accordance with the relevant provisions of national law, of providing effective measures that are adequate in severity, secure compliance, and deprive those responsible of the economic benefit of the infringement, and effectively discourage future infringements.
- 4. The competent authorities of the Contracting Party for the vessel concerned shall co-operate fully with those of the Contracting Party which carried out an inspection to ensure that all evidence of the infringement is prepared and preserved in a form which facilitates judicial action.
- 5. The provisions in this Chapter shall not impose any obligation on the competent authorities of a Contracting Party to give the report from a foreign inspector a higher evidentiary value than it would possess in the inspector's own country.
- 6. Resistance to an inspector or failure to comply with his directions shall be treated by the Flag State of the vessel as if the inspector were an inspector of that State.

#### **Article 39 – Enforcement Measures**

- 1. Each flag State Contracting Party shall take enforcement measures with respect to a vessel, where it has been established, in accordance with its laws that this fishing vessel flying its flag committed a serious infringement listed in Article 37.
- 2. The measures referred to in paragraph 1 may include, in particular depending on the gravity of the offence and in accordance with the pertinent provisions of national law :
  - a) Fines
  - b) Seizure of illegal fishing gear and catches
  - c) Sequestration of the vessel
  - d) Suspension or withdrawal of authorization to fish
  - e) Reduction or withdrawal of the fishing quota
- 3. The flag State Contracting Party of the vessel concerned shall notify to the Executive Secretary, without delay, the appropriate measures taken in accordance with this Article.

#### **Article 40 - Treatment of Reports from Inspectors**

- 1. Inspection and surveillance reports drawn up by NAFO inspectors shall constitute admissible evidence for administrative or judicial proceedings of any Contracting Parties. For establishing facts they shall be treated equally to inspection and surveillance reports of its own inspectors.
- 2. Contracting Parties shall collaborate in order to facilitate judicial or other proceedings arising from a report submitted by an inspector under the scheme, subject to the rules governing the admissibility of evidence in domestic judicial and other systems.

#### **Article 41 - Report on Infringements**

- 1. Contracting Parties shall report to the Executive Secretary by 1 February (for the period 1 July 31 December of the previous year) and 1 September (for the period 1 January 30 June of the current year) each year:
  - a) action taken concerning infringements notified to it by a Contracting Party. The infringements shall continue to be listed on each subsequent report until the action is concluded under the laws of the Flag State; and
  - b) differences that they consider significant between records of catches in the logbooks of vessels of the Contracting Party and inspectors' estimates of catches on board the vessels.
- 2. The report referred to in paragraph 1 shall indicate the current status of the case (e.g. case pending, under appeal, still under investigation) and describe in specific terms any penalties imposed (e.g. level of fines, value of forfeited fish and/or gear, written warning given). The report shall include an explanation if no action has been taken.

3. In case of serious infringement referred to in Article 37, the Contracting Party concerned shall provide the Executive Secretary with a report on the progress of the investigation, including details of any action taken or proposed to be taken in relation to the serious infringement as soon as practicable and in any case within four months following the notification of the infringement and a report on the outcome of the investigation when the investigation is completed.

#### Article 42 - Reports on Inspection and Surveillance Activities

- 1. Contracting Parties shall report to the Executive Secretary by 1 March each year for the previous calendar year:
  - a) the number of inspections conducted by it under this Scheme. The report shall specify the number of inspections on the vessels of each Contracting Party and, in the case of infringement, the date and position of the inspection of the named vessel and the nature of the infringement; and
  - b) the number of air hours flown on patrol, the number of sightings and the number of surveillance reports established with the date, time and position of the sightings in respect of these surveillance reports.

#### **Article 43 - Interpretation or Application**

- 1. In the event of a disagreement concerning the interpretation or application of the provisions of this Scheme, the concerned Contracting Parties shall consult in an attempt to resolve the disagreement.
- 2. If the disagreement remains unresolved following the consultations, the Executive Secretary shall at the request of a Contracting Party refer the disagreement to a special meeting of the Standing Committee on International Control (STACTIC).
- 3. A report on the disagreement shall be drawn up by STACTIC and forwarded to the Fisheries Commission within two months of the STACTIC meeting.
- 4. Upon receipt of the STACTIC report, a Contracting Party may within a further period of two months request a special meeting of the Fisheries Commission to consider the report and to take appropriate action.

# **Chapter V**

#### **INSPECTIONS IN PORT**

#### **Article 44 - Port Inspection Procedures**

- 1. When, in the port of a Contracting Party, a port call is made by a vessel which has been engaged in fishing for stocks subject to the Conservation and Enforcement Measures, that Contracting Party shall ensure that its inspector is present and that, on each occasion when catch is offloaded, an inspection takes place to verify the species and quantities caught. The port inspection report in Annex XIII shall be used. The Contracting Party shall ensure that the interference in the offloading activity is minimized and that the quality of the catch is not adversely affected.
- 2. The quantities landed by species and the quantities retained on board, if any, shall be cross-checked with the quantities recorded in logbooks, catch reports on exit from the Regulatory Area, and reports of any inspections carried out under the Scheme.
- 3. Any information from inspections under Chapter IV shall be verified.
- 4. Inspections shall include verification of mesh size of nets on board and size of fish retained on board.
- 5. Results of port inspections shall include at least the information listed in Annex XIII, Section B.
- 6. The competent authorities of Contracting Parties shall, every two years, check each of their vessels, notified in accordance with Article 19, to certify the correctness of the vessel's plans for fish rooms and other fish storage places. The master shall ensure that a copy of such certification remains on board to be shown to a NAFO inspector if requested.

#### Article 45 - Transmission of Port Inspection Reports

- 1. The competent authorities of the Port State shall, on request, transmit the results of the port inspection to the Flag State of the vessel within 14 working days of the date on which the port inspection was completed.
- 2. A copy of the results of the port inspection shall be transmitted to the Executive Secretary within 30 days as from the date on which the landing was completed and shall be provided to other Contracting Parties on request.
- 3. Where possible, Contracting Parties should transmit the results of the port inspection in accordance with this paragraph in the format defined in Annex XIII, Section A.

## Chapter VI

#### SCHEME TO PROMOTE COMPLIANCE BY NON-CONTRACTING PARTY VESSELS WITH RECOMMENDATIONS ESTABLLISHED BY NAFO

#### Article 46 - Scope and Objectives

- 1. The purpose of this Scheme is to promote compliance by non-Contracting Party vessels with recommendations established by NAFO and to prevent, deter and eliminate fishing activities by non-Contracting Party vessels that undermine the effectiveness of the Conservation and Enforcement Measures established by the Organization.
- 2. Nothing in this Scheme shall affect the sovereign rights of Contracting Parties to impose additional measures to promote compliance by NCP vessels, in accordance with international law.
- 3. This Scheme shall be interpreted in a manner consistent with international law, including the rights of port access in case of force majeur or distress in accordance with the United Nations Law of the Sea, and the principles, rights and obligations in WTO agreements, and be implemented in a fair and transparent manner.

# Article 47 - Sightings and Identifications of non Contracting Party vessels / Presumption of NCP vessels undermining NAFO Conservation and Enforcement Measures

- 1. A non-Contracting Party vessel that has been sighted or by other means identified by a Contracting Party as engaging in fishing activities in the Regulatory Area is presumed to be undermining the effectiveness of Conservation and Enforcement Measures. In the case of any transhipment activities involving a sighted non-Contracting Party vessel, inside or outside the Regulatory Area, the presumption of undermining Conservation and Enforcement Measures applies to any other non-Contracting Party vessel that has engaged in such activities with that vessel.
- 2. For the purposes of paragraph 1, recognizing the adjacent boundary of the NRA with the Convention Area of North East Atlantic Fisheries Commission (NEAFC); the existence of stocks that straddle the boundary between these areas; and the global nature of IUU vessel activities, a non-Contracting Party vessel that has been placed on the NEAFC IUU list is presumed to be engaging in fishing activities in the NRA and thereby undermining the effectiveness of Conservation and Enforcement Measures.
- 3. Information regarding sightings or identifications as specified in paragraph 1 shall be immediately transmitted to the Secretariat. For sightings, the Surveillance Report provided in Annex XII shall be used. The Secretariat shall then transmit this information to all Contracting Parties and other relevant Regional Fisheries Management Organizations within one business day of receiving this information, and to the flag State as soon as possible.
- 4. The Contracting Party shall attempt to inform the vessel that it has been sighted or identified engaging in fishing activities, and is accordingly presumed to be undermining the Conservation and Enforcement Measures, and that this information will be distributed to all Contracting Parties, other Regional Fisheries Management Organizations and to the flag State of the vessel.

#### Article 48 - Inspections at Sea

- 1. NAFO inspectors shall, if appropriate, request permission to board non-Contracting Party vessels that are sighted engaging in fishing activities in the Regulatory Area. If the vessel consents to be boarded the inspectors' findings shall be transmitted to the Secretariat without delay. The Secretariat shall transmit this information to all Contracting Parties and other relevant Regional Fisheries Management Organizations within one business day of receiving this information, and to the Flag State as soon as possible. The non-Contracting Party vessel that is boarded shall be provided with a copy of the findings of the NAFO inspectors.
- 2. Where evidence so warrants, a Contracting Party may take such action as may be appropriate in accordance with international law.

#### **Article 49 - Inspections in Port**

- 1. When a non-Contracting Party vessel referred to in Article 47(1) enters a port of any Contracting Party, it shall be inspected by authorized Contracting Party officials knowledgeable of the Conservation and Enforcement Measures (and this Scheme), and shall not be allowed to land or tranship any fish until this inspection has taken place. Such inspections shall include the vessel's documents, log books, fishing gear, catch onboard and any other matter relating to the vessel's activities in the Regulatory Area.
- 2. Information on the results of all inspections of non-Contracting Party vessels conducted in the ports of Contracting Parties, and any subsequent action, shall immediately be transmitted to all Contracting Parties and other relevant Regional Fisheries Management Organizations through the NAFO Secretariat, and as soon as possible to the relevant flag State(s).

#### **Article 50 - Fishing Activities**

- 1. Contracting Parties shall ensure that their vessels do not receive or deliver transhipments of fish to or from a non-Contracting Party vessel referred to in Article 47 or engage in joint fishing operations with such vessels.
- 2. Landings and transhipments of all fish from a non-Contracting Party vessel referred to in Article 47 shall be prohibited in all Contracting Party ports, unless:
  - a) The vessel establishes that the fish subject to the NAFO convention were caught outside the Regulatory Area; or
  - b) The vessel establishes that it has applied all relevant Conservation and Enforcement Measures.
- 3. Contracting Parties denying landings or transhipments shall inform the vessel, the flag State of the vessel and the NAFO Secretariat of this decision.

#### Article 51 - Notification of presumed IUU Activities and Establishment of a Provisional List

- 1. Upon receipt of information from Contracting Parties pursuant to Articles 47 to 50, the Secretariat shall enter the flag State, vessel name and letters and numbers of registration, and other identifying features of the vessel as available, on a Provisional List. The Secretariat shall place the Provisional List on a secure section of the NAFO website.
- 2. In addition to information submitted from Contracting Parties pursuant to Articles 47 to 50, Contracting Parties may at any time submit to the Secretariat any further information, which might be relevant for the identification of non-Contracting Party vessels that might be carrying out IUU fishing in the Regulatory Area.
- 3. At the same time, the Executive Secretary shall, in consultation with the Chair of STACTIC where practicable, advise relevant non-Contracting Parties of the vessels flying their flag that have been included in the Provisional List and provide the following information to the non-Contracting Party:
  - a) the reasons for the inclusion on the Provisional List and all relevant evidence upon which inclusion of the vessel on the list is based;
  - b) a copy of the NAFO Conservation and Enforcement Measures, including this Scheme;
  - c) request that it take measures in accordance with its applicable legislation to ensure that the vessel or vessels in question desist from any activities that undermine the effectiveness of Conservation and Enforcement Measures;
  - d) a request to report back to NAFO within 30 days from the date the letter is sent on the results of enquiries and/or measures it has taken in respect of the vessel or vessels concerned; and,
  - e) the dates when STACTIC and the General Council will be considering recommendations with respect to the composition of the IUU List, and an invitation to the non-Contracting Party to attend the meeting of STACTIC and the General Council as an observer, with the opportunity to further respond to the request specified in sub-paragraph d).
- 4. The Secretariat shall promptly provide non-Contracting Parties concerned with any additional information received pursuant to Articles 47 to 50 in respect of vessels flying their flag that have already been included on the Provisional List.
- 5. The Secretariat shall promptly distribute any information received from non-Contracting Parties to all Contracting Parties.
- 6. If a non-Contracting Party that has received information regarding one of the vessels entitled to fly its flag pursuant to paragraph 2 agrees to a listing the vessel concerned shall be transferred from the Provisional List to the IUU List.

#### Article 52 - Establishment of the IUU list

- 1. STACTIC shall consider the Provisional List and as appropriate recommend to the General Council that the vessels either:
  - a) be removed from the Provisional List;
  - b) be retained on the Provisional List pending the receipt of further information; or,
  - c) be transferred to the IUU List.
- 2. STACTIC shall only consider vessels for inclusion on the IUU list if the period referred to in Article 51.3.d) has elapsed.
- 3. STACTIC shall undertake a review of the current IUU List and as appropriate recommend to the General Council that vessels are maintained thereon or removed. STACTIC shall only recommend that the General Council remove a vessel from either the Provisional or IUU list if the flag State of the vessel concerned provides satisfactory information to establish that:
  - a) it has taken effective action in response to the IUU fishing in question, including prosecution and imposition of sanctions of adequate severity;
  - b) it has taken measures to ensure the granting of the right to the vessel to fly its flag will not result in IUU fishing;

- c) the vessel has changed ownership and the new owner can establish the previous owner no longer has any legal, financial, or real interests in the vessel, or exercises control over it and that the new owner does not have any legal, financial or real interest in, or exercise control over, a vessel that is on the IUU list or any equivalent type of list established by other Regional Fisheries Management Organizations; or,
- d) the vessel did not take part in IUU fishing.
- 4. The General Council shall review the recommendations made by STACTIC pursuant to this Article, and shall determine the composition of the IUU List.
- 5. The Executive Secretary shall place the IUU List on the NAFO website. This list shall include the name and flag state of the vessel and, where available, the IMO number, the previous name (s), the previous flag state (s), the radio call sign.
- 6. The Secretariat shall transmit the IUU List and any relevant information regarding the List, including the reasons for listing or de-listing each vessel, to the secretariats of the Commission for the Conservation of Antarctic Marine Living Resources (CCAMLR), the North East Atlantic Fisheries Commission (NEAFC) and the South East Atlantic Fisheries Organisation (SEAFO). The Secretariat shall also circulate the IUU List to other regional fisheries management organizations.
- 7. The Secretariat shall provide to relevant flag States the names of vessels on the IUU List flagged to that state.
- 8. Upon receipt of NEAFC's IUU List and any relevant information regarding the list, the Secretariat shall circulate this information to the Contracting Parties. Notwithstanding paragraph 2, vessels that have been added to or deleted from the NEAFC IUU List that are flagged to non-Contracting Parties shall be incorporated into or deleted from the NAFO IUU List as appropriate, unless any Contracting Party objects within 30 days of the date of the transmittal by the Secretariat on the grounds that:
  - a) there is satisfactory information to establish that any of the requirements in paragraph 3 a)-d) have been met with regard to a vessel placed on the NEAFC IUU List, or
  - b) there is satisfactory information to establish that none of the requirements in paragraph 3 a)-d) have been met with regard to a vessel taken off the NEAFC IUU List.

In the event of an objection to a NEAFC IUU-listed vessel being incorporated into or deleted from the NAFO IUU List, such vessel shall be placed on the Provisional List. Article 51 shall not apply to vessels placed on the Provisional List pursuant to this paragraph.

#### **Article 53 - Follow-up Action**

Contracting Parties shall take all necessary measures to the extent possible in accordance with their applicable legislation with regard to vessels on the IUU List, including:

- a) prohibiting fishing vessels, support vessels, refueling vessels, the mother-ships and cargo vessels flying their flag to assist vessels on the IUU List in any way, engage in fish processing operations or participate in any transhipment or joint fishing operations with vessels on the IUU List;
- b) prohibiting the supply of provisions, fuel or other services to vessels on the IUU List.
- c) prohibiting the entry into their ports of such vessels, except in case of force majeure;
- d) prohibiting the change of crew, except as required in relation to force majeure;
- e) refusing authorization of such vessels to fish in waters under their national jurisdiction;
- f) prohibiting the chartering of such vessels;
- g) refusing to entitle such vessels to fly their flag;
- h) prohibiting where traceable the imports of fish coming from such vessels;
- i) prohibiting the landing of fish coming from such vessels;
- encouraging importers, transporters and other sectors concerned, to refrain from negotiating and from transhipping of fish caught by such vessels;
- k) collecting and exchanging any appropriate information regarding vessels appearing on the IUU List with other Contracting Parties, non-Contracting Parties and other Regional Fisheries Management Organizations with the aim of detecting, controlling and preventing false import/export certificates regarding fish from such vessels.

#### Article 54 - Actions vis-à-vis Flag States

- 1. Contracting Parties shall jointly and/or individually request non-Contracting Parties whose vessels appear on the IUU List to co-operate fully with the Organization in order to avoid undermining the effectiveness of the Conservation and Enforcement Measures adopted pursuant to the Convention.
- 2. The General Council shall review, at subsequent annual meetings as appropriate, actions taken by such non-Contracting Parties and identify those that have not rectified their fishing activities.
- 3. Contracting Parties should to the extent possible, consistent with their international obligations and in accordance with applicable legislation -restrict the export and transfer of their formerly licensed fishing vessels to non-Contracting Parties identified in paragraph 2.

# **Chapter VII**

### ELECTRONIC REPORTING, SATELLITE TRACKING AND OBSERVERS

#### Article 55 - Scope

- 1. Only vessels of Contracting Parties with functional VMS systems that have the necessary technical facilities in place to send electronic "observer reports" and "catch reports" are allowed to apply the provisions laid down in this chapter. VMS messages have one hour interval.
- 2. Contracting Parties shall notify the Executive Secretary of their intention to apply the provisions laid down in this chapter 30 days prior to the start of the fishing season.

#### **Article 56 - Implementation**

- 1. Participating Contracting Parties should notify the names of the vessels intending to apply the provisions of this chapter to the NAFO Secretariat. Such vessels shall have observers on board in accordance with Article 27 of the NAFO Conservation and Enforcement Measures.
- 2. However, by way of derogation from these measures a Contracting Party may withdraw observers from vessels applying the provisions of this chapter on the condition that the technical facilities on board the vessel necessary to send electronic "observer reports" and "catch reports" have been tested with the NAFO Secretariat and Contracting Parties with an inspection presence in the Regulatory Area.
- 3. The testing of this exchange shall be deemed successful once data exchanges have been completed with all recipients at a 100% reliability rate.
- 4. A Contracting Party with vessel or vessels applying the provisions of this chapter shall withdraw the observer for no more than 75% of the time that the vessel or vessels spend in the Regulatory Area during the year.
- 5. When withdrawing observers Contracting Parties shall ensure that there is a balance between vessels with observers and without observers, in terms of the type of fishery in which the vessels are engaged.
- 6. Participating Contracting Parties shall provide at all times to the NAFO Secretariat the names of vessels applying the provisions of this chapter as well as the period during which they have no observer onboard. The Executive Secretary shall forward this information to all Contracting Parties.
- 7. In the case where a vessel without an observer is found by an inspector to be engaged in any infringement, the Contracting Party shall apply the provisions of Article 36, paragraphs 2 to 9 of the Scheme, as appropriate, and, when the vessel is not re-routed, it shall embark an observer without delay.
- 8. In addition to their duties under the Conservation and Enforcement Measures observers on board vessels applying the provisions of this chapter shall report daily by electronic channels via the FMC to the NAFO Secretariat ("OBR report") of his duties described in Article 27.4. a) i) to iv) of the Conservation and Enforcement Measures.

#### **Article 57 - Daily Reports**

- 1. Masters of vessels and observers applying the provisions of this chapter shall transmit daily reports by division.
- 2. The daily reports are to be received by the NAFO Secretariat by 1200 UTC daily. The report period will run from 0001 hours to 2400 hours of the previous day.
- 3. The catch reported in the daily report of the master will correspond with those recorded in the log.

- 4. The daily reports shall include as appropriate the amounts, by Division, of the following categories:
  - a) The daily catch by species retained on board
  - b) Discarding
  - c) Undersize fish
- 5. If the electronic means of transmitting daily reports (to and from FMC) is not functioning, the master and the observer will continue to report daily by other means keeping a written log of these transmissions on board and available to inspectors.
- 6. The templates for Daily Catch (CAX) and Observer Reports (OBR) are contained in Annex XX(a).

#### Article 58 - Data Collection/Compilation/Analysis

- 1. The Executive Secretary shall collect and compile, on a weekly basis, the data provided by the daily catch reports to compare, among other items, catch rates of species caught by Division, by-catch percentage rate, discard rates for similar fisheries. The details of this data compilation are outlined in Annex XX (b).
- 2. The Executive Secretary shall forward this information to Contracting Parties with an inspection presence.
- 3. The NAFO Secretariat shall monitor the receipt of daily reports from each vessel applying the provisions of this chapter. When a report has not been received for 2 consecutive days, the NAFO Secretariat will notify the relevant Contracting Party as well as Contracting Parties with an Inspection Presence.
- 4. The Executive Secretary shall make available as soon as possible the information received under paragraphs 2 and 3 to other Contracting Parties with an active inspection presence in the Regulatory Area. All reports and messages shall be treated in a confidential manner.

#### Article 59 - Costs

1. Subject to any other arrangements between Contracting Parties, each Contracting Party shall pay all its costs associated with this system.

#### **Article 60 - Evaluation**

Each Contracting Party (including those with an inspection presence) shall submit at the annual meeting a report containing all necessary information to evaluate the effectiveness of the implementation of the provisions of Chapter VII. STACTIC supported by the Executive Secretary should evaluate the results on the basis of the criteria set out below as well as the objectives identified, together with any recommendations or proposals:

- a) Compliance overall and notably comparison between vessels with and without observers.
- b) Assessment by the Executive Secretary on issues related to data compatibility, data collection/compilation, and data transmission.
- c) Cost/savings; for the industry; for the authorities of the Contracting Party (including those with an inspection presence); for the NAFO Secretariat.
- d) Interaction with traditional means of control.
- e) Technical functioning of the Scheme and reliability.

# Annex I.A Annual Quota Table

QUOTA TABLE. Total allowable catches (TACs) and quotas (metric tons) for 2008 of particular stocks in Subareas 1-4 of the NAFO Convention Area. The values listed include quantities to be	
taken both inside and outside the 200-mile fishing zone, where applicable.	

Species	Cod			Redfish				American plaice		Yellowtail	Witch	
Division/Contracting Party	3L	3М	3N O	3LN	3M	30	Sub-Area 2 and Div. 1F+3K	3LNO	3M	3LNO	3L	3NO
Canada		0	0	0	500	6000	385 <sup>2,4</sup>	0	0	15112 <sup>5</sup>		0
Cuba		0	-	0	1750		385 <sup>2,4</sup>	-	-	-		-
Denmark (Faroe Islands and Greenland)		0	-	-	69 <sup>19</sup>		9627 <sup>2,3</sup>	-	-	-		-
European Union		0 <sup>11</sup>	0 <sup>11</sup>	0 <sup>11</sup>	7813 <sup>12</sup>	7000	<u>9627<sup>2,3</sup></u> 2503 <sup>2,15</sup>	0	011	-		0 <sup>11</sup>
France (St. Pierre et Miquelon)		-	-	-	69 <sup>19</sup>		385 <sup>2,4</sup>	-	-	310 <sup>5</sup>		-
Iceland		-	-	-	-		9627 <sup>2,3</sup>	-	-	-		-
Japan		-	-	-	400	150	385 <sup>2,4</sup>	-	-	-		-
Korea		-	-	-	69 <sup>19</sup>	100	385 <sup>2,4</sup>	-	-	-		-
Norway		0	-	-	-		9627 <sup>2,3</sup>	-	-	-		-
Russia		0	0	0	9137	6500	9627 <sup>2,3</sup>	-	0	-		0
Ukraine						150	385 <sup>2,4</sup>					
United States of America		-	-	-	69 <sup>19</sup>		385 <sup>2,4</sup>	-	-	-		-
Others		0	0	0	124	100	-	0	0	78 <sup>5</sup>		0
TOTAL ALLOWABLE CATCH	*	*	<b>*</b> 20	*	8500 <sup>8,16</sup>	20000	12516 <sup>10,17</sup>	*16	*	15500 <sup>9</sup>	*20	*

Species	White hake	Capelin	Skates	Greenland halibut	Squid ( <i>Illex</i> ) <sup>1</sup>	Shrimp	
Division/Contracting Party	3NO	3NO	3LNO	3LMNO	Sub-areas 3+4	3L	3NO
Canada	2500	0	2250	1778	N.S. <sup>6</sup>	20824	
Cuba		0		-	510	278	
Denmark (Faroe Islands and Greenland)		-		206	-	278	
European Union	5000	0 <sup>11</sup>	8500	6951 <sup>18</sup>	<u>N.S. <sup>6</sup></u> 611 <sup>13</sup>	1392 <sup>14</sup>	
France (St. Pierre et Miquelon)		-		194	453	278	
Iceland		-		-	-	278	
Japan		0		1215	510	278	
Korea		-		-	453	278	
Norway		0		-	-	278	
Russia	500	0	2250	1512	749	278	
Ukraine				-		278	
United States of America		-		-	453	278	
Others	500	-	500	07	794	0	
TOTAL ALLOWABLE CATCH	8500 <sup>16</sup>	*21	13500	11856	34000	25000	*

\* Ban on fishing in force – The provisions of Article 11, paragraph 1.b) shall apply.

<sup>1.</sup> Any quota listed for squid may be increased by a transfer from any "coastal state" as defined in Article 1, paragraph 3 of the NAFO Convention, provided that the TAC for squid is not exceeded. Transfers made to Contracting Parties conducting fisheries for squid in the Regulatory Area shall be reported to the Executive Secretary, and the report shall be made as promptly as possible.

<sup>2.</sup> The Contracting Parties shall notify the Executive Secretary every second week of catches taken by its vessels from this allocation until accumulated reported catch reaches 50%, after which time weekly notification shall apply. The Executive Secretary shall notify without delay all Contracting Parties the dates on which accumulated reported catch taken by vessels of Contracting Parties estimated equal to 50% and then 100% of that allocation.

<sup>3.</sup> Quota to be shared by vessels from Denmark (Greenland and Faroe Islands), European Union, Iceland, Norway and Russia. Catches in the NAFO Convention Area shall be deducted from the quotas allocated in the NEAFC Convention Area.

- <sup>4.</sup> Quota to be shared by vessels from Canada, Cuba, France (St. Pierre et Miquelon), Japan, Korea, Ukraine and USA.
- <sup>5.</sup> Contracting Parties shall inform the Executive Secretary before 01 December 2007 of the measures to be taken to ensure that total catches do not exceed the levels indicated.
- <sup>6.</sup> The allocation to these Contracting Parties are as yet undetermined, although their sum shall not exceed the difference between the total of allocations to other Contracting Parties and the TAC (= 29,458 tons).

<sup>7.</sup> In 2005, the previous 935 t "Others" quota was assigned to three Contracting Parties. When the TAC exceeds 30,000 t the next 1,300 t beyond 30,000 will be allocated to an Others quota which can be accessed by those who do not hold Greenland halibut allocation. In deciding the relevant contributions of Contracting Parties to the 1,300 t Others quota, the Fisheries Commission will take into account the fact that some Contracting Parties received a benefit from the 935 t quota which was reassigned in 2005.

- 8. Each Contracting Party shall notify the Executive Secretary every second week of catches taken by its vessels from this stock until accumulated reported catch reaches 50%, after which time weekly notification shall apply. Not more than 4250 tons may be fished before 01 July 2008. The Executive Secretary shall notify without delay all Contracting Parties of the date on which, for this stock, accumulated reported catch taken by vessels of the Contracting Parties is estimated to equal 50% and then 100% of the TAC.
- <sup>9.</sup> The provisions of Article 11, paragraph 1.b) of the Conservation and Enforcement Measures shall apply.
- <sup>10.</sup> In the case of the NEAFC decision which modifies the level of TAC in 2008 as compared to 2007, these figures shall be accordingly adjusted by NAFO and formalized through a mail vote.
- <sup>11.</sup> Including fishing entitlements of Estonia, Latvia, and Lithuania following their accession to the European Union and in accordance with sharing arrangements of the former USSR quota adopted by the Fisheries Commission at its Annual Meeting in 2003 (FC Working Paper 03/7).
- <sup>12.</sup> Including allocations of 1571 tonnes each for Estonia, Latvia and Lithuania out of a sharing of 20,000 tonnes, following their accession to the European Union.
- <sup>13</sup> Allocations of 128 tonnes each for Estonia, Latvia and Lithuania as well as 227 tonnes for Poland out of a TAC of 34,000 tonnes, following their accession to the European Union.
- <sup>14.</sup> Including allocations of 278 tonnes each for Estonia, Latvia, Lithuania and Poland out of a TAC of 25,000 tonnes, following their accession to the European Union
- <sup>15.</sup> Allocation of 2,234 tonnes for Lithuania and 269 tonnes to Latvia following their accession to the European Union.
- <sup>16.</sup> Applicable to 2008 and 2009.
- <sup>17.</sup> The quota shares in footnotes 4 and 15 can only be fished in the NAFO Regulatory Area. If an increase in the overall TAC as defined in footnote 10 leads to an increase in these shares, the first 500 tonnes of that increase shall be added to the quota share referred to in footnote 4.
- <sup>18.</sup> Including an allocation of 389 tonnes for Estonia, Latvia, and Lithuania following their accession to the European Union.
- <sup>19.</sup> Notwithstanding the provisions of footnote 8 and without prejudice to future agreements on allocations, these quotas may be fished in their entirety by these Contracting Parties.
- <sup>20.</sup> Applicable to 2008, 2009, and 2010.
- <sup>21.</sup> Applicable until at least 2012.

## Annex I.B Effort Allocation Scheme for Shrimp Fishery in the NAFO Regulatory Area Div. 3M, 2008

CONTRACTING PARTY	NUMBER OF FISHING DAYS	NUMBER OF VESSELS
Canada	456	16
Cuba	100	1
Denmark		
– Faroe Islands	1606	8
– Greenland	515	14
European Union	3293 <sup>1</sup>	33 <sup>1</sup>
France (in respect of St Pierre et Miquelon)	100	1
Iceland	N/A	N/A
Japan	100	1
Korea	100	1
Norway	1985	32
Russia	2100	N/A
Ukraine	100	1
USA	100	1

<sup>1</sup> Including fishing entitlements transferred from Poland (100 fishing days with one vessel), Estonia (1667 fishing days with 8 vessels), Latvia (490 fishing days with 4 vessels) and Lithuania (579 fishing days with 7 vessels) following their accession to the European Union.

List of species						
Common English Name	Scientific Name	3- Alpha Code	Common English Name	Scientific Name	3- Alpha Code	
	Groundfish		Grou	ndfish (continued)		
Atlantic Cod	Gadus morhua	COD	Polar cod	Boreogadus saida	POC	
	Melanogrammus	COD			PUC	
Haddock	aeglefinus	HAD	Roundnose grenadier	Coryphaenoides rupestris	RNG	
Atlantic redfishes	Sebastes sp.	RED	Roughhead grenadier	Macrourus berglax	RHG	
Golden redfish	Sebastes marinus	REG	Sandeels (=Sand Lances)	Ammodytes sp.	SAN	
Beaked redfish (deepwater)	Sebastes mentella	REB	Sculpins	Myoxocephalus sp.	SCU	
Acadian redfish	Sebastes fasciatus	REN	Scup	Stenotomus chrysops	SCP	
Silver hake	Merluccius bilinearis	HKS	Tautog	Tautoga onitis	TAU	
Red hake*	Urophycis chuss	HKR	Tilefish	Lopholatilus chamaeleonticeps	TIL	
Pollock (=Saithe)	Pollachius virens	POK	White hake*	Urophycis tenuis	HKW	
American plaice	Hippoglossoides	PLA	Longfin hake	Urophycis chesteri	GPE	
American place	platessoides	PLA	Threebeard rockling	Gaidropsarus ensis	GDE	
Witch flounder	Glyptocephalus	WIT	Wolffishes (NS)	Anarhichas sp.	CAT	
	cynoglossus		Atlantic wolffish	Anarhichas lupus	CAA	
Yellowtail flounder	Limanda ferruginea	YEL	Spotted wolffish	Anarhichas minor	CAS	
	1	i	Northern wolffish	Anarhichas denticulatus	CAB	
Greenland halibut	Reinhardtius hippoglossoides	GHL	Groundfish (NS)		GRO	
Atlantic halibut	Hippoglossus hippoglossus	HAL		Pelagics		
Winter flounder	Pseudopleuronectes americanus	FLW	Atlantic herring	Clupea harengus	HER	
Summer flounder	Paralichthys dentatus	FLS	Atlantic mackerel	Scomber scombrus	MAC	
Windowpane flounder	Scophthalmus aquosus	FLD	Atlantic butterfish	Peprilus triacanthus	BUT	
Flatfishes (NS)	Pleuronectiformes	FLX	Atlantic menhaden	Brevoortia tyrannus	MHA	
American angler (=Goosefish)	Lophius americanus	ANG	Atlantic saury	Scomberesox saurus	SAU	
Atlantic searobins	Prionotus sp.	SRA	Bay anchovy	Anchoa mitchilli	ANB	
Atlantic tomcod	Microgadus tomcod	TOM	Bluefish	Pomatomus saltatrix	BLU	
Blue antimora	Antimora rostrata	ANT	Crevalle jack	Caranx hippos	CVJ	
Blue whiting	Micromesistius poutassou	WHB	Frigate tuna	Auxis thazard	FRI	
Cunner	Tautogolabrus adspersus	CUN	King mackerel	Scomberomourus cavalla	KGM	
Cusk (=Tusk)	Brosme brosme	USK	Atlantic Spanish mackerel	Scomberomourus maculates	SSM	
Greenland cod	Gadus ogac	GRC	Sailfish	Istiophorus platypterus	SAI	
Blue ling	Molva dypterygia	BLI	White marlin	Tetrapturus albidus	WHM	
Ling	Molva molva	LIN	Blue marlin	Makaira nigricans	BUM	
Lumpfish =(Lumpsucker)	Cyclopterus lumpus	LUM	Swordfish	Xiphias gladius	SWO	
Northern kingfish	Menticirrhus saxatilis	KGF	Albacore tuna	Thunnus alalunga	ALB	
Northern puffer	Sphoeroides maculatus	PUF	Atlantic bonito	Sarda sarda	BON	
Eelpouts (NS)	Lycodes sp.	ELZ	Little tunny	Euthynnus alletteratus	LTA	
Ocean pout	Macrozoarces americanus	OPT	Bigeye tunny	Thunnus obesus	BET	

# Annex II List of species

Common English Name	Scientific Name	3- Alpha Code	Common English Name	Scientific Name	3-Alpha Code
Pelagics (continued)			Other	Fish (continued)	
Northern bluefin tuna	Thunnus thynnus	BFT	Spotted weakfish	Cynoscion nebulosus	SWF
Skipjack tuna	Katsuwonus pelamis	SKJ	Squeteague (Gray Weakfish)	Cynoscion regalis	STG
Yellowfin tuna	Thunnus albacares	YFT	Striped bass	Morone saxatilis	STB
Tunas (NS)	Scombridae	TUN	Sturgeons (NS)	Acipenseridae	STU
Pelagic fish (NS)		PEL	Tarpon	Tarpon (=megalops) atlanticus	TAR
	Other Fish		Trouts (NS)		
Alewife	Alosa pseudoharengus	ALE	White perch	Morone americana	PEW
Amberjacks	Seriola sp.	AMX	Alfonsinos (NS)	Beryx sp.	ALF
American conger	Conger oceanicus	COA	Spiny (=picked ) dogfish	Squalus acantias	DGS
American eel	Anguilla rostrata	ELA	Dogfishes (NS)	Squalidae	DGX
Atlantic hagfish	Myxine glutinosa	MYG	Sand Tiger shark	Odontaspis taurus	CCT
American shad	Alosa sapidissima	SHA	Porbeagle	Lamna nasus	POR
Argentines (NS)	Argentina sp.	ARG	Shortfin mako shark	Isurus oxyrinchus	SMA
Atlantic croaker	Micropogonias undulatus	СКА	Dusky shark	Carcharhinus obscurus	DUS
Atlantic needlefish	Strongylura marina	NFA	Great Blue shark	Prionace glauca	BSH
Atlantic salmon	Salmo salar	SAL	Large sharks (NS)	Squaliformes	SHX
Atlantic silverside	Menidia menidia	SSA	Atlantic Sharpnose shark	Rhizoprionodon terraenova	RHT
Atlantic thread herring	Opisthonema oglinum	THA	Black Dogfish	Centroscyllium fabricii	CFB
Daird'a aliakhaad	Alana aanbalwa bairdii	AL C	Boreal (Greenland)	Sonmnousus	CCK
Baird's slickhead	Alepocephalus bairdii	ALC	shark Deal/ing abort/	microcephalus	GSK BSK
Black drum Black seabass	Pogonias cromis Centropristis striata	BDM BSB	Basking shark Skates (NS)	Cetorhinus maximus Raja sp.	SKA
Blueback herring	Alosa aestivalis	BBH	Little skate	Leucoraja erinacea	RJD
Capelin	Mallotus villosus	САР	Arctic skate	Amblyraja hyperborea	RJG
Chars (NS)	Salvelinus sp.	CHR	Barndoor skate	Dipturus laevis	RJL
Cobia	Rachycentron canadum	CBA	Winter skate	Leucoraja ocellata	RJT
Common (Florida) pompano	Trachinotus carolinus	POM	Thorny skate (Starry Ray)	Amblyraja radiata	RJR
Gizzard shad	Dorosoma cepedianum	SHG	Smooth skate	Malcoraja senta	RJS
Grunts (NS)	Pomadasyidae	GRX	Spinytail skate (Spinetail Ray)	Bathyraja spinicauda	RJQ
Hickory shad	Alosa mediocris	SHH	Finfishes (NS)	Dairiyraja Spiriicadda	FIN
Lanternfish	Notoscopelus sp.	LAX		nvertebrates	
Editterninsh			Long-finned squid		
Mullets (NS)	Mugilidae	MUL	( <i>Loligo</i> )	Loligo pealei	SQL
North atlantic	Peprilus alepidotus		( <i>"9")</i>		541
harvestfish	(=paru)	HVF	Short-finned squid (Illex)	<i>Illex illecebrosus</i> Loliginidae,	SQI
Pigfish	Orthopristis chrysoptera	PIG	Squids (NS)	Ommastrephidae	SQU
Rainbow smelt	Osmerus mordax	SMR	Atlantic razor clam	Ensis directus	CLR
Red drum	Sciaenops ocellatus	RDM	Hard clam	Mercenaria mercenaria	CLH
Red porgy	Pagrus pagrus	RPG	Ocean quahog	Arctica islandica	CLQ
Rough scad	Trachurus lathami	RSC	Soft clam	Mya arenaria	CLS
Sand perch	Diplectrum formosum	PES	Surf clam	Spisula solidissima	CLB
Sheepshead	Archosargus probatocephalus	SPH	Stimpson's surf clam	Spisula polynyma	CLT
Spot croaker	Leiostomus xanthurus	SPT	Clams (NS)	Prionodesmacea, Teleodesmacea	CLX

Common English Name	Scientific Name	3-Alpha Code					
Invertebrates (continued)							
Bay scallop	Argopecten irradians	SCB					
Calico scallop	Argopecten gibbus	SCC					
Iceland scallop	Chylamys islandica	ISC					
Sea scallop	Placopecten magellanicus	SCA					
Scallops (NS)	Pectinidae	SCX					
American cupped oyster	Crassostrea virginica	OYA					
Blue mussel	Mytilus edulis	MUS					
Whelks (NS)	Busycon sp.	WHX					
Periwinkles (NS)	Littorina sp.	PER					
Marine molluscs (NS)	Mollusca	MOL					
Atlantic rock crab	Cancer irroratus	CRK					
Blue crab	Callinectes sapidus	CRB					
Green crab	Carcinus maenas	CRG					
Jonah crab	Cancer borealis	CRJ					
Queen crab	Chionoecetes opilio	CRQ					
Red crab	Geryon quinquedens	CRR					
Stone king crab	Lithodes maia	КСТ					
Marine crabs (NS)	Reptantia	CRA					
American lobster	Homarus americanus	LBA					
Northern prawn	Pandalus borealis	PRA					
Aesop shrimp	Pandalus montagui	AES					
Penaeus shirmps (NS)	Penaeus sp.	PEN					
Pink (=Pandalid) shrimps	Pandalus sp.	PAN					
Marine crustaceans (NS)	Crustacea	CRU					
Sea-urchin	Strongylocentrotus sp.	URC					
Marine worms (NS)	Polycheata	WOR					
Horseshoe crab	Limulus polyphemus	HSC					
Marine invertebrates (NS)	Invertebrata	INV					

\*In accordance with a recommendation adopted by STACRES at the 1970 Annual Meeting (ICNAF Redbook 1970, Part I, Page 67), hakes of the Genus *Urophycis* are designated as follows for statistical reporting: (a) hake reported from Subareas 1, 2, and 3, and Divisions 4R, S, T and V be designated as white hake, *Urophycis tenuis*; (b) hake taken by line gears or any hake greater than 55 cm standard length, reagardless of how caught, from Divisions 4W and X, Subarea 5 and Statistical Area 6 be designated as white hake, *Urophycis tenuis*; (c) Except as noted in (b), other hake of the Genus *Urophycis* taken in Divisions 4W and X, Subarea 5 and Statistical Area 6 be designated as red hake, *Urophycis chuss* 

# Annex III Minimum Fish Size\*

Species	Gilled and gutted fish whether or not skinned; fresh or chilled, frozen, or salted.				
	Whole	Head Off	Head and Tail Off	Head Off and Split	
Atlantic Cod	41 cm	27 cm	22 cm	27/25 cm**	
Greenland halibut	30 cm	N/A	N/A	N/A	
American plaice	25 cm	19 cm	15 cm	N/A	
Yellowtail flounder	25 cm	19 cm	15 cm	N/A	

\* Fish size refers to fork length for Atlantic cod; whole length for other species.

\*\*Lower size for green salted fish.

# **Annex IV** Formats for Register of Vessels

# A. Fishing vessels:

Data Element	Code	Mandatory /Optional	Remarks
Start record	SR	М	System detail; indicates start of record
Address	AD	М	Message detail; destination, "XNW" for NAFO Secretariat
From	FR	М	Message detail; ISO-3 code of the transmitting Contracting Party
Record Number	RN	М	Message detail; message serial number in current year
Record Date	RD	М	Message detail; date of transmission
Record Time	RT	М	Message detail; time of transmission
Type of Message	TM	М	Message detail; message type, "NOT" as Notification of authorized vessels
Vessel Name	NA	М	Vessel registration detail; name of the vessel
Radio Call Sign	RC	М	Vessel registration detail; international radio call sign of the vessel
Flag State	FS	М	Vessel registration detail; State where the vessel is registered
Internal Reference Number	IR	O <sup>1</sup>	Vessel registration detail; Unique Contracting Party vessel number as ISO-3 flag state code followed by number
External Registration Number	XR	М	Vessel registration detail; the side number of the vessel
Port Name	РО	0	Vessel registration detail; port of registration or home port
Vessel Owner	VO	M <sup>2</sup>	Vessel registration detail; responsible for using the vessel
Vessel Charterer	VC	M <sup>2</sup>	Vessel registration detail; responsible for using the vessel
Vessel Type	TP	0	Vessel characteristic, FAO vessel code (Annex V.A)
Vessel Gear	GE	0	Vessel characteristic, FAO statistical classification of fishing gear (Annex VI)
Vessel capacity	VT		Vessel characteristic; vessel capacity in pairs as needed
measurement method		М	"OC" "OSLO" convention 1947,
			"LC" "London" convention ICTM-69
tonnage		М	total capacity in tonnage
Vessel length	VL		Vessel characteristic; length in meters in pairs as needed
measurement method		М	"OA" overall; "PP" between perpendiculars
length		М	length in meters
Vessel Power	VP		Vessel characteristic; engine power in pairs as needed
measurement method		М	"KW" total installed engine power in vessel as kilowatts,
			"HP" total installed engine power as horsepower
Power		М	total installed engine power
Limited Authorization	LU	0	License detail; authorization subject to specific restrictions on operation in the R.A., "Yes" or "No"
End of record	ER	М	System detail; indicates end of the record

<sup>1</sup> Mandatory when used as a single identification in other messages.

<sup>2</sup> Whichever one is appropriate.

## B. Research Vessels

## Information on the vessel

- (a) name of vessel owner and address;
- (b) type and name of vessel;
- (c) length, beam and draft of vessel;
- (d) port of registration, registration number, and radio call sign;
- (e) a note whether the vessel is a permanent research vessel or the period for which the vessel will be employed as a research vessel; and
- (f) for vessels which are temporarily employed in research only, purpose and area of research and plan of research program.

# Annex V Fishing Vessel Codes

# A. Main Vessel Types

FAO Code	Type of vessel	FAO Code	Type of vessel
BO	Protection vessel	NOX	Lift netter NEI
СО	Fish training vessel	PO	Vessel using pumps
DB	Dredger non continuous	SN	Seine netter
DM	Dredger continuous	SO	Seiner
DO	Beamer	SOX	Seiner NEI
DOX	Dredger NEI	SP	Purse seiner
FO	Fish carrier	SPE	Purse seiner european
FX	Fishing vessel NEI	SPT	Tuna purse seiner
GO	Gill netter	ТО	Trawler
HOX	Mother ship NEI	ТОХ	Trawlers NEI
HSF	Factory mother ship	TS	Side trawler
КО	Hospital ship	TSF	Side trawler freezer
LH	Hand liner	TSW	Side trawler wetfish
LL	Long liner	ТТ	Stern trawler
LO	Liner	TTF	Stern trawler freezer
LP	Pole and line vessel	ТТР	Stern trawler factory
LT	Troller	TU	Outrigger trawlers
МО	Multipurpose vessels	WO	Trap setter
MSN	Seiner hand liner	WOP	Pot vessels
MTG	Trawler drifter	WOX	Trap setters NEI
MTS	Trawler purse seiner	ZO	Fish research vessel
NB	Lift netter tender	DRN	Drifnetter
NO	Lift netter		

NEI = Not Elsewhere Identified

## B. Main vessel activities

Alpha Code	Category
ANC	Anchoring
DRI	Drifting
FIS	Fishing
HAU	Hauling
PRO	Processing
STE	Steaming
TRX	Trans-shipping on or off loading
ОТН	Others - to be Specified

# Annex VI Gear Codes

Gear Categories	Standard Abbreviation Code	Gear Categories	Standard Abbreviation Code	
SURROUNDING NETS	couc	GILLNETS AND ENTANGLING	coue	
		NETS		
With purse lines (purse seines)	PS	Set gillnets (anchored)	GNS	
One boat operated purse seines	PS1	Drift nets	GND	
Two boat operated purse seines	PS2			
Without purse lines (lampara)	LA	Encircling gillnets	GNC	
		Fixed gillnets (on stakes)	GNF	
SEINE NETS	SB	Trammel nets	GTR	
Boat or vessel seines	SV	Combined gillnets-Trammel nets	GTN	
Danish seines	SDN	Gillnets and entangling nets (not specified)	GEN	
Scottish seines	SSC	Gillnets (not specified)	GN	
Pair seines	SPR			
Seine nets (not specifed)	SX	TRAPS		
		Pots	FPO	
TRAWLS		Stationary uncovered pound-nets	FPN	
		Fyke nets	FYK	
Bottom trawls		Stow nets	FSN	
Beam trawls	TBB	Barriers, fences, weirs, etc.	FWR	
Otter trawls <sup>1</sup>	OTB	Aerial traps	FAR	
Pair trawls	PTB	Traps (not specified)	FIX	
Nephrops trawls	TBN			
Shrimp trawls	TBS	HOOKS AND LINES		
Bottom trawls (not specified)	TB	Hand-lines and pole-lines (hand operated) <sup>2</sup>	LHP	
Midwater trawls		Hand-lines and pole-lines (mechanized) $^{2}$	LHM	
Otter trawls	OTM	Set lines (longlines set)	LLS	
Pair trawls	PTM	Drifting longlines	LLD	
Shirmp trawls	TMS	Longlines (not specified)	LLL	
Midwater trawls (not specified)	TM	Trolling lines	LTL	
Otter twin trawls	OTT	Hooks and lines (not specified) $^{3}$	LX	
Otter shrimp twin trawls	OTS	Hooks and fines (not specified)	2.1	
Otter trawls (not specified)	OT			
Pair trawls (not specified)	PT	<b>GRAPPLING AND WOUNDING</b>		
Other trawls (not specified)	TX	Harpoons	HAR	
other trawis (not speenled)	174	mapoons	max	
DREDGES		HARVESTING MACHINES		
Boat dredges	DRB	Pumps	HMP	
Hand dredges	DRH	Mechanized dredges	HMD	
	Ditti	Harvesting machines (not specified)	HMX	
LIFT NETS		sound mannes (not specified)		
Portable lift nets	LNP	MISCELLANEOUS GEAR <sup>4</sup>	MIS	
Boat operated lift nets	LNB	MOULDANEOUD UEAR		
Shore operated stationary lift nets	LNS	RECREATIONAL FISHING GEAR	RG	
Lift nets (not specified)	LNS		KO	
FALLING GEAR		GEAR NOT KNOWN OR NOT SPECIFIED	NK	
Cast nets	FNC			
Falling Gear (not specified)	FG			

<sup>1</sup> Fisheries agencies may indicate side and stern bottom and side and stern midwater trawls, as OTB-1 and OTB-2, and OTM-1 and OTM-2, respectively.

<sup>2</sup> Including jigging lines.

<sup>3</sup> Code LDV for dory operated line gears will be maintained for historical data purposes.

<sup>4</sup>This item includes: hand and landing nets, drive-in-nets, gathering by hand with simple hand implements with or without diving equipment, poisons and explosives, trained animals, electrical fishing.

# Annex VII Vessel Documents

Elements to be included in documents onboard vessels over 10 metres in length:

- its name, if any
- the letter(s) of the port or district in which it is registered, and the number(s) under which it is registered
- its international radio call sign, if any
- the names and addresses of the owner(s) and, where applicable, the charterers
- its length and engine power

# Annex VIII Recording of Catch (Logbook Entries)

## FISHING LOGBOOK ENTRIES

Item of Information	Standard Code
Vessel name	
Vessel nationality	
Vessel registration number	
Registration port	
Types of gear used (separate record for different gear types)	
Type of gear	
Date - day - month - year	
Position - latitude - longitude - statistical area	
* <sup>1</sup> No. of hauls during the 24-hour period	
* <sup>2</sup> No. of hours gear fished during the 24-hour period	
Species names (Annex II)	
Daily catch of each species (metric tons round fresh weight)	50
Daily catch of each species for human consumption in the	
form of fish	
Daily catch of each species for reduction	
Daily discard of each species	
Place(s) of transhipment	
Date(s) of transhipment	
Master's signature	
Instructions	

Instructions:

\*<sup>1</sup> When two or more types of gear are used in the same 24-hour period, records should be separate for the different types.

\*<sup>2</sup> Please see Annex II for Species codes; Annex VI for applicable gear and attachment codes.

# Annex IX VMS Data Format

Data Element:	Field Code:	Mandatory / Optional	Remarks:
Start record	SR	М	System detail; indicates start of record
Address	AD	М	Message detail; destination; "XNW" for NAFO
Sequence Number	SQ	$M^1$	Message detail; message serial number in current year
Type of Message	$\mathrm{TM}^4$	М	Message detail; message type, "POS" as Position report/message to be communicated by VMS or other means by vessels with a defective satellite tracking device
Radio call sign	RC	М	Vessel registration detail; international radio call sign of the vessel
Trip Number	TN	0	Activity detail; fishing trip serial number in current year
Vessel Name	NA	0	Vessel registration detail; name of the vessel
Contracting Party Internal Reference Number	IR	0	Vessel registration detail. Unique Contracting Party vessel number as ISO-3 flag state code followed by number
External Registration Number	XR	0	Vessel registration detail; the side number of the vessel
Latitude	LA	$M^2$	Activity detail; position at time of transmission
Longitude	LO	$M^2$	Activity detail; position at time of transmission
Latitude (decimal)	LT	M <sup>3</sup>	Activity detail; position at time of transmission
Longitude (decimal)	LG	M <sup>3</sup>	Activity detail; position at time of transmission
Date	DA	М	Message detail; date of transmission
Time	TI	М	Message detail; time of transmission
End of record	ER	М	System detail; indicates end of the record

<sup>1</sup> Optional in case of a VMS message

<sup>2</sup> Mandatory for manual messages

<sup>3</sup> Mandatory for VMS messages

<sup>4</sup> Type of message shall be "ENT" for the first VMS message from the Regulatory Area as detected by the FMC of the Contracting Party. Type of message shall be "EXI" for the first VMS message from outside the Regulatory Area as detected by the FMC of the Contracting Party, and the values for latitude and longitude are, in this type of message, optional. Type of message shall be "MAN" for reports communicated by vessels with a defective satellite tracking device in accordance with Article 25 (5).

# Annex X Format for the Communication of Catches and Reports by Fishing Vessels

Data Element	Field Code	Mandatory/ Optional	Remarks
Start record	SR	М	System detail; indicates start of record
From	FR	М	Name of transmitting Party
Address	AD	М	Message detail; destination, "XNW" for NAFO
Sequence Number	SQ	М	Message detail; serial number in current year
Type of Message	ТМ	М	Message detail; message type, "COE" as Catch on Entry report
Radio call sign	RC	М	Vessel registration detail; international radio call sign of the vessel
Trip Number	TN	0	Activity detail; fishing trip serial number in current year
Vessel Name	NA	0	Vessel registration detail; name of the vessel
Master Name	MA	М	Name of the master of vessel
External Registration Number	XR	0	Vessel registration detail; the side number of the vessel.
Latitude	LA	М	Activity detail; position at time of transmission
Longitude	LO	М	Activity detail; position at time of transmission
Relevant Area	RA	М	NAFO Division into which the vessel is about to enter
Date	DA	М	Message detail; date of transmission
Time	TI	М	Message detail; time of transmission
On Board	OB	М	Total round weight of fish by species (3-alpha code) on board upon entry into the Regulatory Area in kilograms rounded to the nearest 100 kilograms. Allow several pairs of fields, consisting of species +9 weight, with each field separated by a space, e.g. //OB/species weight species weight species weight//
Directed Species	DS	М	Directed species. Allow several species to be entered with the value separated by spaces, e.g. //DS/species species species//
End of record	ER	М	System detail; indicates end of the record

# 1) "Catch on ENTRY" report

# 2) "Catch" report

Data Element	Field Code	Mandatory/ Optional	Remarks
Start record	SR	М	System detail; indicates start of record
Address	AD	М	Message detail; destination, "XNW" for NAFO
From	FR	М	Message detail; Address of the transmitting party (ISO-3)
Sequence Number	SQ	М	Message detail; serial number in current year
Type of Message	TM	М	Message detail; message type, "CAT" for Catch report
Radio call sign	RC	М	Vessel registration detail; international radio call sign of the vessel
Trip Number	TN	0	Activity detail; fishing trip serial number in current year
Vessel Name	NA	0	Vessel registration detail; name of the vessel
Contracting Party Internal	IR	0	Vessel registration detail; unique Contracting Party vessel number as ISO-3
Reference Number			flag state code followed by number
External Registration Number	XR	0	Vessel registration detail; the side number of the vessel
Relevant Area	RA	М	Activity detail; NAFO Division
Latitude	LA	$M^1$	Activity detail; position at time of transmission
Longitude	LO	$M^1$	Activity detail; position at time of transmission
Daily Catch	CA	М	Activity detail; cumulative catch by species retained onboard, either since
			commencement of fishing in the R.A. <sup>2</sup> or last "Catch" report, in pairs as
			needed
species			FAO species code
live weight			Live weight in kilograms rounded to the nearest 100 kilograms.

Days Fished	DF	0	Activity detail; number of fishing days in the R.A. <sup>2</sup> either since						
			commencement of fishing or last "Catch" report						
Date	DA	М	Message detail; date of transmission						
Time	TI	М	Message detail; time of transmission						
End of record	ER	М	System detail; indicates end of record						

<sup>1</sup>Optional if the vessel is subject to satellite tracking in accordance with Article 25(1). <sup>2</sup>Meaning the first "Catch" report in current fishing trip in the R.A.

# 3) "TRANSHIPMENT" report

Data Element	Field Code	Mandatory/ Optional	Remarks									
Start record	SR	М	System detail; indicates start of record									
From	FR	М	Name of transmitting Party									
Address	AD	М	Message detail; destination, "XNW" for NAFO									
Sequence Number	SQ	М	Message detail; message serial number in current year									
Type of Message	TM	М	Message detail; message type, "TRA" as Transhipment report									
Radio call sign	RC	М	Vessel registration detail; international radio call sign of the vessel									
Trip Number	TN	0	Activity detail; fishing trip serial number in current year									
Vessel Name	NA	0	Vessel registration detail; name of the vessel									
Master Name	MA	0	Name of master of vessel									
External Registration Number	XR	0	Vessel registration detail; the side number of the vessel									
Quantity on-loaded or off-loaded	KG		Quantity by species on-loaded or off-loaded in the R.A., in pairs as needed.									
species		М	FAO species code									
live weight		М	live weight in kilograms, rounded to the nearest 100 kilograms									
Transhipped To	TT	M <sup>1</sup>	Vessel registration detail; International radio call sign of the receiving vessel									
Transhipped From	TF	$M^1$	Vessel registration detail; International radio call sign of the donor vessel									
Latitude	LA	M <sup>2</sup>	Activity detail; estimated latitude where the master intends to do the transhipment									
Longitude	LO	M <sup>2</sup>	Activity detail; estimated longitude where the master intends to do the transhipment									
Predicted Date	PD	M <sup>2</sup>	Activity detail; estimated date UTC when the master intends to do the transhipment (YYYYMMDD)									
Predicted Time	РТ	M <sup>2</sup>	Activity detail; estimated time UTC when the master intends to do the transhipment (HHMM)									
Date	DA	М	Message detail; date of transmission									
Time	TI	М	Message detail; time of transmission									
End of record	ER	М	System detail; indicates end of the record									

<sup>1</sup>Whichever one is appropriate <sup>2</sup>Optional for reports sent by the receiving vessel after the transhipment.

# 4) "Catch on EXIT" report

Data Element	Field Code	Mandatory/ Optional	Remarks						
Start record	SR	М	System detail; indicates start of record						
Address	AD	М	Message detail; destination, "XNW" for NAFO						
From	FR	М	Name of transmitting party						
Sequence Number	SQ	М	Message detail; message serial number in current year						
Type of Message	TM	М	Message detail; "COX" as Catch on Exit report						
Radio call sign	RC	М	Vessel registration detail; international radio call sign of the vessel						
Trip Number	TN	0	Activity detail; fishing trip serial number in current year						
Vessel Name	NA	0	Vessel registration detail; name of the vessel						
Master Name	MA	0	Name of master of vessel						
External Registration Number	XR	0	Vessel registration detail; the side number of the vessel						
Latitude	LA	$O^1$	Activity detail; position at time of transmission						
Longitude	LO	$O^1$	Activity detail; position at time of transmission						
Relevant Area	RA	М	NAFO area from which the vessel is about to exit						
Catch	CA		Activity detail; Cumulative catch retained on board by species, either since commencement of fishing in the R.A. or last "Catch" report (CAT) or (CAX), if such a report is sent according to Chapter VII, in pairs as needed.						
species		Μ	FAO species code						
live weight		М	Live weight in kilograms, rounded to the nearest 100 kilograms						
Days Fished	DF	О	Activity detail; number of fishing days in the Regulatory Area either since commencement of fishing or last "Catch" report						
Date	DA	М	Message detail; date of transmission						
Time	TI	М	Message detail; time of transmission						
End of record	ER	М	System detail; indicates end of the record						

<sup>1</sup>Optional if the vessel is subject to satellite tracking in accordance with Article 25(1).

# 5) "PORT of landing" report

Data Element	Field Code	Mandatory/ Optional	Remarks
Start record	SR	М	System detail; indicates start of record
From	FR	М	Name of transmitting Party
Address	AD	М	Message detail; destination, "XNW" for NAFO
Sequence Number	SQ	М	Message detail; serial number of the report from the vessel in the relevant year
Type of Message	TM	М	Message detail; message type, "POR"
Radio call sign	RC	М	Vessel registration detail; international radio call sign of the vessel
Trip Number	TN	0	Activity detail; fishing trip serial number in current year
Vessel Name	NA	0	Vessel registration detail; name of the vessel
Name of Master	MA	0	Name of master of vessel
External Registration Number	XR	0	Vessel registration detail; the side number of the vessel
Latitude	LA	$M^1$	Activity detail; position at time of transmission
Longitude	LO	M <sup>1</sup>	Activity detail; position at time of transmission
Coastal state	CS	М	Activity detail; coastal state of Port of Landing
Name of Port	PO	М	Activity detail; name of Port for landing
Predicted Date	PD	М	Activity detail; estimated date UTC when the master intends to be in port (YYYYMMDD)
Predicted Time	РТ	М	Activity detail; estimated time UTC when the master intends to be in port (HHMM)
Quantity to be landed species live weight	KG	М	Activity detail; quantity by species to be landed in the Port, in pairs as needed. FAO species code live weight in kilograms, rounded to the nearest 100 kilograms
Quantity on board species live weight	OB	М	Activity detail; quantity by species on-board, in pairs as needed. FAO species code live weight in kilograms, rounded to the nearest 100 kilograms
Date	DA	М	Message detail; UTC date of transmission
Time	TI	М	Message detail; UTC time of transmission
End of record	ER	М	System detail; indicates end of the record

<sup>1</sup>Optional if a vessel is subject to satellite tracking.

# Annex XI Report of Inspection

### **REPORT OF INSPECTION**

## THE NORTHWEST ATLANTIC FISHERIES ORGANIZATION

### (Inspector: Please use CAPITAL BLOCK LETTERS)

### AUTHORIZED INSPECTOR(s)

------

1.	NAME(s) CONTRACTING PARTY
2.	Name and Identifying letters and/or Number of Vessel Carrying Inspector(s)
INFORM	IATION ON VESSEL INSPECTED
3.	Contracting Party and Port of Registry
4.	Vessel's Name and Registration Number
5.	Master's Name
6.	Owner's Name and Address
7.	Position as determined by inspecting vessel's master atUTC; LatLong

8. Position as determined by fishing vessel's master at ......UTC; Lat...... Long......

## DATE AND TIMES THE INSPECTION COMMENCED AND FINISHED

9. Date ...... Time arrived on board ...... UTC-Time of Departure ...... UTC

## MESH MEASUREMENT - IN MILLIMETERS

10. Type of Net\_\_\_\_\_

Codend (inclusive of lengthener(s), if any) - Samples of 20 meshes 100 mm+\_\_\_\_\_

### Width (Mesh Size)

Average Legal Width Size

1 <sup>st</sup>										
Net										
$2^{nd}$										
Net										

Chafer - Samples of \_\_\_\_\_ meshes

1 <sup>st</sup>										
Net										
2 <sup>nd</sup>										
Net										

### Rest of Net - Samples of 20 meshes

$1^{st}$										
Net										
2 <sup>nd</sup>										
Net										

11. Have the records of catches been retained aboard for the duration of the quota period? YES/NO

### Result of Inspection of Fish on board

### 12. Result of Inspection of Fish Observed in last tow (if appropriate)

TOTAL TONS	ALL SPECIES TAKEN	PERCENTAGE OF EACH

### 13. Result of inspection of catches on board

Fish species with 3-Alpha Code	Inspectors Estimate (tonnes)

Inspectors comments on how estimates were calculated:

### 14. Summary of catches from logbooks for current fishing trip/quota period:

DATE OF ENTRY INTO	DIVISION	FISH SPECIES WITH	CATCH	HOW	DISCARDS
REGULATORY AREA		3-ALPHA CODE	(METRIC TONS)	PROCESSED	

Nature of infringement:	
Signature of inspector:	
Signature of master:	

### COMMENTS AND OBSERVATIONS

16.	Documents inspected following an infringement
17.	Comments: (In the case of a difference between the inspector's estimates of the catches on board and the related summaries of catches from the logbooks, note this difference with the percentage)
18.	Subjects of photographs taken relating to an infringement
19.	Other comments, statements and/or observations by Inspector(s)
20.	Statements of Second Inspector or Witness
21.	Name and Signature of Second Inspector or Witness
22.	Signature of Inspector in charge
23.	Statement of Master's Witness(es)
24.	Name and Signature of Master's Witness(es)
25.	Acknowledgement and receipt of report:
	I, the undersigned, Master of the vessel, hereby confirm that a copy of this report and second photographs taken have been delivered to me on this date. My signature does not constitute acceptance of any part of the contents of the report.
	Date Signature
26.	Comments and signature by the Master of vessel
	COPY TO MASTER, ORIGINAL TO BE RETAINED BY INSPECTOR FOR REQUIRED DISTRIBUTION

15.

- 1. The forms for the Report of Inspection shall be collated in a booklet with each page having an original and two self-carbon copies (preferably coloured and preferably 1 yellow and 1 green).
- 2. Page packets are to be perforated at the top and bottom of the page for easy removal.
- 3. Items 1 through 8 and item 17 of the Report are to be highlighted with red ink.
- 4. Booklets should be bound preferably with 20 complete sets of the 3-page report.
- 5. The size of every page, after removal from the packet, should be 355.5 mm (14") in length by 216 mm (8 1/2") in width.

# Annex XII Surveillance Report Form

### THE NORTHWEST ATLANTIC FISHERIES ORGANIZATION SURVEILLANCE REPORT PART I

### AUTHORIZED INSPECTORS

1. Name(s)	Do	cument Identity No.(s)	
	•••••		•••••
e ;	Surveillance Craft Area at (Posn)	on (Date) (time) UTC	
DETAILS OF VESSEL OBS	ERVED		
<ul><li>4. Vessels Name and Letters a</li><li>5. Other Identifying Features</li></ul>	and Numbers of Registra (Type of vessel, colour)	ation of hull, superstructure, etc.)	
6. Date/Time UTC When Firs Position at Time at First I.I	t Identified D. NAFO Sub Div Lat Long	Course of	& Speed
7. WEATHER CONDITIONS Wind Dir Wind Speed	Sea State		
8. DETAILS OF PHOTOGRA	APHS TAKEN		
Date/Tim	ne	Posn.	Altitude in case of air surveillance
a b c d			

### PART II (to be completed by the inspector not less than 72 hours following the observation recorded in Part I)

## (NOT APPLICABLE TO NON-CONTRACTING PARTIES)

I hereby certify that to date, in respect of the fishing vessel .....information received by the .....authorities from the competent authorities of the Contracting Party ...... pursuant to Articles 25 and 26 of the Conservation and Enforcement Measures, does not correspond with the observation recorded in Part I of this report.

Authorized Inspector: .....

Signature: .....

# Annex XIII Port Inspection Report

A. "PORT INSPECTION REPORT" FORM					
Page n°			Of		
1. INSPECTION REFERENCE					
Inspection authority	[				
Date of the report	[				
Port of inspection	[				
Vessel name	[				
2. TRIP INFORMATION <sup>1</sup>					
Date trip started					
Trip number <sup>2</sup>					
Activity in the NAFO RA :					
Date Entry in the RA					
Date Exit from the RA					
Other areas visited					
Date trip ended					
3. VESSEL IDENTIFICATION <sup>3</sup>					
External Identification					
International Radio Call Sign					
Flag State					
NAFO Contracting Party					
Home port					
Vessel owner					
Vessel operator					
Master name					

# 4. **RESULT OF INSPECTION OF DISCHARGE<sup>4</sup>**

### 4.1. General information

Starting of discharge :	Date	Time	
Ending of discharge :	Date	Time	
Has vessel discharged all catches on board?	YES	If YES, fill in tab	le 4.2
board :	NO	If NO, fill table 4	.3
Comments			

## 4.2 Quantity discharged

Species (FAO Code)	Presentation	Live Weight (Log Book, kg)	Conversion factor	Landing Processed Wt (kg)	Equivalent live weight (kg)	Diff. (kg)	Diff. (%)
Comments							

## 4.3 Quantity staying on board the vessel

*To be filled where part of the catches stay on board after completion of discharge* 

Species	Presentation	Conversion factor	Process weight (kg)	Equivalent live weight (kg)
Comments				

## 5. GEAR INSPECTION IN PORT<sup>5</sup>

# 5.1 General data

Number of gear inspected Date gear inspection		
Has the vessel been cited?		
If Yes, complete the full "verification of inspection	$\Box$ Y	es
in port" form.		
If No, complete the form with the exception of the		0
NAFO Seal Details.		

# 5.2 Otter Trawl details

NAFO Seal number			
Is seal undamaged?	Yes	No	
Gear Type:			
Attachments:			
Grate Bar Spacing (mm)			
Mesh Type:			
Average mesh sizes (mm)			
TRAWL PART			

TRAWL PART	
Wings:	
Body:	
Lengthening. Piece:	
Codend:	

# 6. INFRINGEMENTS AND FOLLOW-UP

6.1	Sea Inspectio	n					
			Infringement	s resulting fro	m		
			Inspections in	side NAFO R.	A.		
Inspection Party Date		Date of insp.	Division	NAFO CEM infringement legal reference			

# 6.2 Port Inspection Infringements results

	(a) - Confirmation of Infringements found at sea inspection						
NAFO CEM	NAFO CEM infringement legal reference				ingement legal	reference	

	(b) - Infringements found at sea inspection and not possible to be confirmed during the Port Inspection.		
Comments :			

	(c) - Additional infringements found during the Port Inspection						
NAFO CEM infringement legal reference National Infringement legal reference							

 1			

Follow-up comments :		

# **B. INFORMATION TO BE INSERTED IN THE REPORT**

## 1. INSPECTION REFERENCES

Data Element	M /O	Category ; Definition	
Inspection authority	М	Inspection detail : Name of the inspection authority or of the alternate body nominated by the authority	
Date	М	Inspection detail : Date the report is compiled	
Port of inspection	М	Vessel activity detail : Place where the vessel is inspected : port followed by ISO –3 code of the country as "St Johns / CAN"	
Vessel Name	М	Vessel registration detail; name of the vessel	

# 2. TRIP INFORMATION

Data Element	M /O	Category ; Definition
Date trip started	М	Vessel activity details : date started the current fishing trip
Vessel trip number	0	Vessel activity details : Number of the fishing trip in current year
Date Entry in the RA	М	Vessel activity details : Date the vessel entered the NRA for the current fishing trip
Date Exit from the RA	М	Vessel activity details : Date the vessel exited from the NRA for the current fishing trip
Other areas visited	0	Vessel activity detail : other area where vessel have been fishing during the current trip
Date trip Ended	М	Vessel activity details : date ended the current fishing trip

### 3. VESSEL IDENTIFICATION

Data Element	M /O	Category ; Definition
External Identification	М	Vessel registration details : Side Number of the vessel
Number		
International Radio Call Sign	М	Vessel registration details : International Radio Call Sign of the vessel
Flag State	М	Vessel registration detail; State where the vessel is registered, 3-ISO country code
NAFO Contracting Party	0(1)	Vessel registration detail :NAFO contracting party of the vessel, as ISO code of
		the country, EUR for European Community, NCP for Non Contracting Party
Home port	0	Vessel registration details : Port of registration of the vessel or homeport
Vessel owner	М	Vessel registration details : name and address of the vessel owner
Vessel operator	M (2)	Vessel registration details : responsible for using the vessel
Master name	0	Vessel activity details : name of the master

if different from the flag state
 if different from the vessel owner

# 4. RESULT OF INSPECTION ON DISCHARGE

### 4.1 General information

Data Element	M /O	Category ; Definition
Start date of discharge	М	Discharge detail : date the vessel started discharge
End date of discharge	М	Discharge detail : date the vessel finished discharge
Has vessel landed all	М	Discharge detail : Has vessel landed all catches on board ?, answer Y if yes, N if not
catches on board ?		
Comments	0	Discharge detail : comments as necessary.
		If discharge as not been completed, please give an estimation on catch still on board

### 4.2 Quantity discharged

Data Element	M /O	Category ; Definition
Species	М	Discharge detail : FAO 3-alpha code (part V, schedule II, attachment II)
Presentation	М	Discharge detail : Product form
Live Weight	М	Quantities determined from the logbook.
Conversion factor	0	Product detail : Conversion factor as define by the master for the corresponding
		species, size and presentation, optional if already mention in table B
Process weight	М	Discharge detail : Quantities landed by species and presentation, in kilograms of
		product, rounded to the nearest 10 kg
Equivalent live weight	М	Discharge detail : Quantities landed in equivalent live weight, as "product weight x
		conversion factor", in kilograms, rounded to the nearest 10 kg
Comments	0	Discharge Details : free text area

### 4.3 Quantities staying on board the vessel

Data Element	M /O	Category ; Definition
Species	М	Discharge detail : FAO 3-alpha code (part V, schedule II, attachment II)
Presentation	М	Discharge detail : Product form
Conversion factor	0	Product detail : Conversion factor as define by the master for the corresponding
		species, size and presentation, optional if already mention in table B
Process weight	М	Discharge detail : Quantities landed by species and presentation, in kilograms of
		product, rounded to the nearest 10 kg
Equivalent live weight	М	Discharge detail : Quantities landed in equivalent live weight, as "product weight x
		conversion factor", in kilograms, rounded to the nearest 10 kg
Comments	0	Discharge Details : free text area

# 5. RESULT OF GEAR INSPECTION<sup>6</sup>

## 5.1 General information

Data Element	M /O	Category ; Definition
Date of inspection	М	Inspection detail : Date of current gear inspection
Inspected gear	М	Inspection detail : number of gear checked during port inspection

### 5.2 Otter trawl details

Data Element	M /O	Category ; Definition
NAFO seal number M		Inspection detail (if required) : Number of the NAFO seal attached to the gear after inspection at sea
Is Seal Undamaged ?	М	Whether NAFO inspection seal is intact "yes" or "no"
Gear type	М	International Standard Statistical Classification of the Fishing Gear , OTB for otter trawl
Attachments		Otter trawl detail : attachment to footrope
Grade bar spacing	М	Otter trawl detail : grade bar spacing in millimetres
Mesh type	М	Otter trawl detail : respectively mesh type: SQ for square mesh , DI for diamant mesh
Mesh size average	М	Otter trawl detail : average mesh size in the trawl part, by pair
Trawl part	М	Trawl part measured
Mesh size	М	Mesh size in millimetres

## 6. INFRINGEMENTS AND FOLLOW-UP

### 6.1 Sea inspection

Data Element	M /O	Category ; Definition
Inspectors team	М	Contracting Party name; Fishery Patrol Vessel name
Date of inspection	М	
Legal reference	М	Mention of the NAFO CEM Chapter; Article(s) paragraph(s) for each infringement

#### 6.2 Port inspection infringements results

(a) – Confirmation of Infringements found at sea inspection			
Data Element	M /O	Category ; Definition	
Identification of the	М	Mention of the NAFO CEM Chapter; Article(s) paragraph(s) for each infringement	
NAFO infringement	IVI	Mention of the NAFO CEM Chapter, Article(s) paragraph(s) for each infingement	
Identification of the			
National	0	Mention of the National Reg. title Chapter; Article(s) paragraph(s) for each infringement	
infringement			

## (c) – Additional infringements found during the Port Inspection

Data Element	M /O	Category ; Definition	
Identification of the	М	Mention of the NAFO CEM Chapter; Article(s) paragraph(s) for each infringement	
NAFO infringement	IVI	Menuoli of the NAFO CEM Chapter, Article(s) paragraph(s) for each infringement	
Identification of the			
National	0	Mention of the National Reg. title Chapter; Article(s) paragraph(s) for each infringement	
infringement			

<sup>&</sup>lt;sup>1</sup> To be filled in by the inspection authority or any alternate body nominated by the authorities as soon as the vessel land to port, based on logbook records.

<sup>&</sup>lt;sup>2</sup> Where applicable

<sup>&</sup>lt;sup>3</sup> To be filled in based on the license information

<sup>&</sup>lt;sup>4</sup> To be filled in after completion of discharge

<sup>&</sup>lt;sup>5</sup> Verification shall be done when non-compliance have been cited / observed during inspection at sea. To be filled in when port inspection also concerns inspection of gears on board. A detail form shall be filled in for every gear having been subject to port inspection.

<sup>&</sup>lt;sup>6</sup> Verification shall be done when non-compliance have been cited / observed during inspection at sea. To be filled in when port inspection also concerns inspection of gears on board. A detail form shall be filled in for every gear having been subject to port inspection.

# Annex XIV Mesh Measurements and Gauges

#### 1. Description of mesh gauges

- a. A mesh gauge to be used for determining mesh sizes shall be 2 mm thick, flat, of durable material and non-deformable. It shall be designed either as a number of parallel-edged sides connected by tapering edges with a taper of 1:8 on each side or only tapering edges with the taper defined above. The mesh gauge shall have a hole at the narrowest extremity.
- b. The face of the mesh gauge shall be inscribed with the width in millimetres both on the parallel-sided section, if this design is used and on the tapering section. In the case of the latter, the width shall be inscribed for every interval of 1mm and the width shall be indicated at regular intervals.

#### 2. Use of the mesh gauge

- a. The net shall be kept stretched so that the meshes are stretched in the direction of the long diagonal.
- b. The tapered end of the mesh gauge described in point 1 shall be inserted into the mesh opening in a direction perpendicular to the netting along the long axis of the net.
- c. The gauge shall be inserted into the mesh opening either manually or using a weight until the mesh gauge is stopped by the resistance of the mesh at the tapering edges.

### 3. Selection of meshes for measuring

- a. The meshes to be measured shall form a series of 20 consecutive meshes selected in the direction of the long axis of the net.
- b. Meshes positioned less than 50 cm from lacings, ropes and codlines shall not be measured. This distance shall be measured perpendicular to the lacings, the ropes or the codline with the net stretched in the direction of measuring. Any mesh that has been mended or torn or to which attachments to the net are fixed shall not be measured.
- c. By way of derogation from 3a), the meshes to be measured need not be consecutive if this is prevented by the application of 3b).
- d. Nets shall be measured only when wet and non-frozen.

#### 4. Sizes of individual meshes

- a. The size of a mesh shall be equal to the width of the gauge inscribed at the point where the gauge is stopped when used in accordance with point 2.
- b. The sides of a mesh shall be accepted as being of the same length if, when measured, the two knots that keep the mesh together in the lateral direction appear to be off the centre of the mesh gauging device.

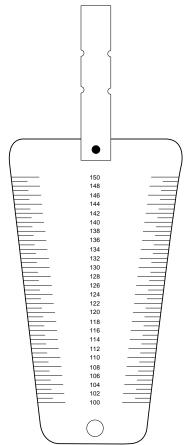
#### 5. Determination of the mesh size of a net

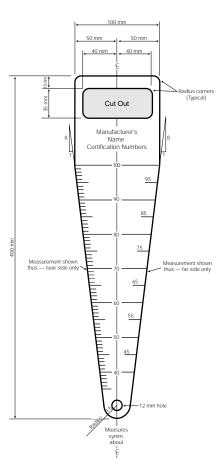
- a. The mesh size of a net shall be expressed in mm as the average of the sizes of the total number of meshes selected and measured according to points 3 and 4. The average value shall be rounded up to the next full number of millimetres.
- b. The total number of meshes to be measured is specified in point 6.

#### 6. Mesh gauging procedure

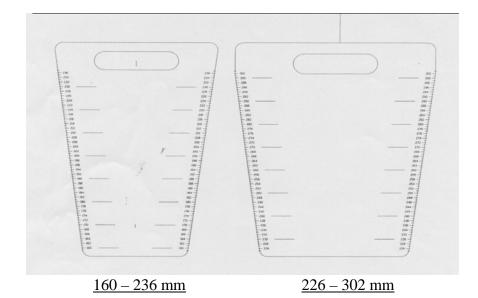
- a. Only meshes which have 4 sides, equally long, of the same material, and 4 permanent joints or knots are permitted.
- b. Mesh size shall be calculated by averaging:
  - in respect of the codend of a net, including any lengthener(s), the measurements, in millimeters, of any 20 consecutive meshes running parallel to the long axis of the codend, beginning at the after end of the codend, and at least 10 meshes from the lacings; and
  - in respect of any part of a net, the measurements, in millimeters, of any 20 consecutive meshes that are at least 10 meshes from the lacings.

# EXAMPLE OF LARGE SIZE GAUGE





## **EXAMPLE OF SKATE GAUGES**



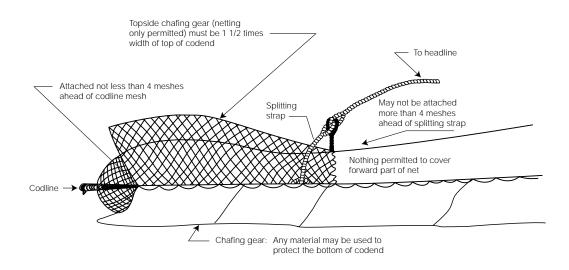
# EXAMPLE OF SMALL SIZE GAUGE

# Annex XV Authorized Topside Chafers

### 1. ICNAF-type topside chafer

The ICNAF-type topside chafer is a rectangular piece of netting to be attached to the upper side of the codend of the trawl net to reduce and prevent damage so long as such netting conforms to the following conditions:

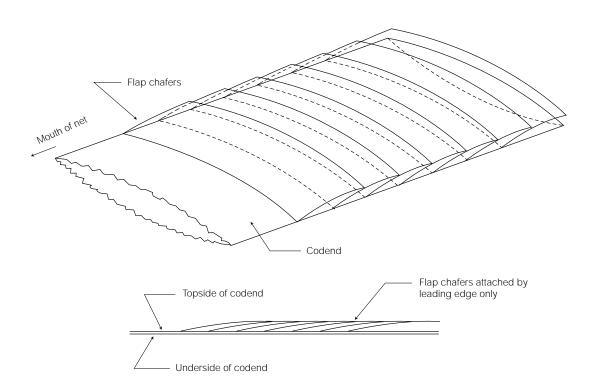
- (a) this netting shall have a mesh size not less than that specified for the codend in Article 12;
- (b) this netting may be fastened to the codend only along the forward and lateral edges of the netting and at no other place in it, and shall be fastened in such a manner that it extends forward of the splitting strap no more than four meshes and ends not less than four meshes in front of the cod line mesh; where a splitting strap is not used, the netting shall not extend to more than one-third of the codend measured from not less than four meshes in front of the cod line mesh;
- (c) the width of this netting shall be at least one and a half times the width of the area of the codend which is covered, such widths to be measured at right angles to the long axis of the codend.



### 2. Multiple flap-type topside chafer

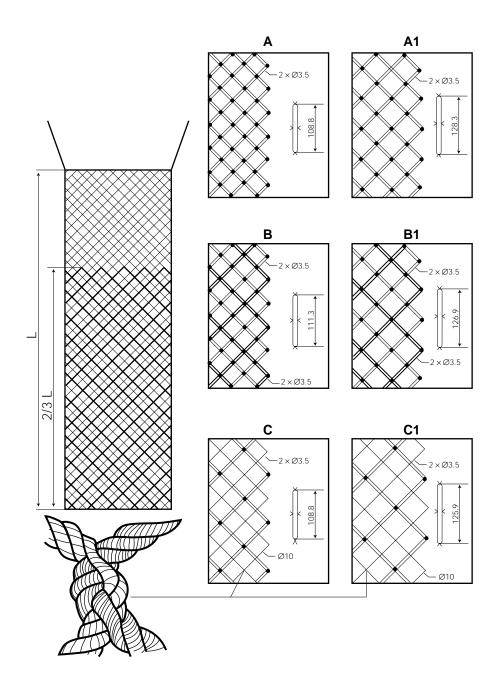
The multiple flap-type topside chafer is defined as pieces of netting having in all their parts meshes the size of which, whether the pieces of netting are wet or dry, is not less than that of the codend, provided that:

- (i) each piece of netting
  - (a) is fastened by its forward edge only across the codened at right angles to its long axis;
  - (b) is of a width of at least the width of the codend (such width being measured at right angles to the long axis of the codend at the point of attachment); and
  - (c) is not more than ten meshes long; and
- (ii) the aggregate length of all the pieces of netting so attached does not exceed two-thirds of the length of the codend.



### 3. Large-mesh (modified Polish-type) topside chafer

The large-mesh topside chafer consists of a rectangular piece of netting made of the same twine material as the codend, or of a single, thick, knotless twine material, attached to the rear portion of the upper side of the codend and extending over all or any part of the upper side of the codend and having in all its parts a mesh size twice that of the codend when measured wet and fastened to the codend along the forward, lateral and rear edges only of the netting in such a way that each mesh of the netting coincides with four meshes of the codend.




# Annex XVI Document of Identity

## INSPECTOR'S/TRAINEE'S DOCUMENT OF IDENTITY

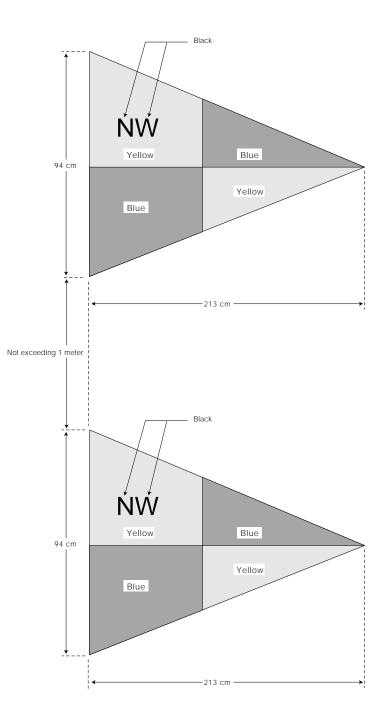
(not smaller than 8.5 cm x 5.5 cm).

Front






# Annex XVII NAFO Inspection Pennants



# Annex XVIII NAFO Inspection Seal



# The NAFO Inspection Seal shall be as follows:

Name	LOB TAG
Mark	
Material	
Colour	orange
Melt index	
Density	
Breaking point (load)	

# Annex XIX Rules on Confidentiality

### PROVISIONS ON SECURE AND CONFIDENTIAL TREATMENT OF ELECTRONIC REPORTS AND MESSAGES TRANSMITTED PURSUANT TO ARTICLES 25-26 OF THE CONSERVATION AND ENFORCEMENT MEASURES.

#### 1. Field of application

The provisions set out below shall apply to all electronic reports and messages transmitted and received pursuant to Articles 25-26 of the Conservation and Enforcement Measures, hereinafter referred to as "reports and messages".

#### 2. General Provisions

- 2.1. The Executive Secretary and the appropriate authorities of Contracting Parties transmitting and receiving reports and messages shall take all necessary measures to comply with the security and confidentiality provisions set out in sections 3 and 4.
- 2.2. The Executive Secretary shall inform all Contracting Parties of the measures taken in the secretariat to comply with these security and confidentiality provisions.
- 2.3. The Executive Secretary shall take all the necessary steps to ensure that the requirements pertaining to the deletion of reports and messages handled by the Secretariat are complied with.
- 2.4. Each Contracting Party shall guarantee the Executive Secretary the right to obtain as appropriate, the rectification of reports and messages or the erasure of reports and messages the processing of which does not comply with the provisions of the Conservation and Enforcement Measures.
- 2.5. Notwithstanding the provisions in Article 25.8, the Fisheries Commission may instruct the Executive Secretary not to make available the reports and messages received under Article 25 and 26 to a Contracting Party, where it is established that the Contracting Party in question has not complied with these security and confidentiality provisions.

#### 3. Provisions on Confidentiality

- 3.1. Reports and messages shall be used only for the purposes stipulated in the Conservation and Enforcement Measures. No report or message referred to in section 1 shall be kept in a computer database at the Secretariat unless explicitly provided for in the Conservation and Enforcement Measures.
- 3.2. Each inspecting Contracting Party shall make available reports and messages only to their means of inspection and their inspectors assigned to the Scheme of Joint International Inspection and Surveillance. Reports and messages shall be transmitted to the inspection platforms and inspectors not more than 48 hours prior to entry into the Regulatory Area.
- 3.3. The Executive Secretary shall delete all the original reports and messages referred to in section 1 from the database at the Secretariat by the end of the first calendar month following the year in which the reports and messages have originated. Thereafter the information related to the catch and movement of the fishing vessels shall only be retained by the Executive Secretary, after measures have been taken to ensure that the identity of the individual vessels can no longer be established.
- 3.4. The Executive Secretary shall not make available reports and messages to other parties than those specified explicitly in Article 25.8 of the Conservation and Enforcement Measures.
- 3.5. Inspecting Contracting Parties may retain and store reports and messages transmitted by the Secretary until 24 hours after the vessels to which the reports and messages pertain have departed from the Regulatory Area without re-entry. Departure is deemed to have been effected six hours after the transmission of the intention to exit from the Regulatory Area.

### 4. Provisions on security

## 4.1 Overview

Inspecting Contracting Parties and the Secretariat shall ensure the secure treatment of reports and messages in their respective electronic data processing facilities, in particular where the processing involves transmission over a network. Contracting Parties and the Secretariat must implement appropriate technical and organizational measures to protect reports and messages against accidental or unlawful destruction or accidental loss, alteration, unauthorized disclosure or access, and against all inappropriate forms of processing.

The following security issues must be addressed from the outset:

- System access control: The system has to withstand a break-in attempt from unauthorized persons.
- Authenticity and data access control: The system has to be able to limit the access of authorized parties to a predefined set of data only.
- Communication security: It shall be guaranteed that reports and messages are securely communicated.
- Data security: It has to be guaranteed that all reports and messages that enter the system are securely stored for the required time and that they will not be tampered with.
- Security procedures:

Security procedures shall be designed addressing access to the system (both hardware and software), system administration and maintenance, backup and general usage of the system.

Having regard to the state of the art and the cost of their implementation, such measures shall ensure a level of security appropriate to the risks represented by the processing of the reports and the messages.

Security measures are described in more detail in the following paragraphs.

### 4.2 System Access Control

For their main computer systems the Contracting Parties and the Secretariat shall aim to meet the criteria of a C2-level trusted system, (as described in Section 2.2 of the U.S. Department of Defence Trusted Computer System Evaluation Criteria (TCSEC), DOD 5200.28-STD, December 1985).

The following features are some of the ones provided by a C2-level trusted system:

- A stringent password and authentication system. Each user of the system is assigned a unique user identification and associated password. Each time the user logs on to the system he/she has to provide the correct password. Even when successfully logged on the user only has access to those and only those functions and data that he/she is configured to have access to. Only a privileged user has access to all the data.
- Physical access to the computer system is controlled.
- Auditing; selective recording of events for analysis and detection of security breaches.
- Time-based access control; access to the system can be specified in terms of times-of-day and days-of-week that each user is allowed to login to the system.
- Terminal access control; specifying for each workstation which users are allowed to access.

#### 4.3 Authenticity and Data Access Security

Data exchange protocols for electronic transmission of reports and messages between Contracting Parties and the Secretariat shall be duly tested by the Secretariat and approved by the Fisheries Commission. Electronic transmission is subject to security procedures laid down in this Annex.

#### 4.4 **Communication Security**

Appropriate encryption protocols duly tested by the Secretariat and approved by the Fisheries Commission shall be applied to ensure confidentiality and authenticity.

#### 4.5 Data Security

Access limitation to the data shall be secured via a flexible user identification and password mechanism. Each user shall be given access only to the data necessary for his task.

#### 4.6 Security Procedures

Each Contracting Party and the Executive Secretary shall nominate a security system administrator. The security system administrator shall review the log files generated by the software, properly maintain the system security, restrict access to the system as deemed needed and act as a liaison with the Secretariat in order to solve security matters.

# Annex XX (a)

1. Daily Catch Report – Chapter VII (CAX)

Data Element	Code	Mandatory / Optional	Remarks	
Start record	SR	М	System detail; indicates start of record	
Address	AD	М	Message detail; destination, "XNW" for NAFO	
Sequence Number	SQ	М	Message detail; message serial number in current year	
Type of Message	TM	М	Message detail; message type, "CAX" as Catch report	
Radio call sign	RC	М	Vessel registration detail; international radio call sign of the vessel	
Trip Number	TN	0	Activity detail; fishing trip serial number in current year	
Vessel Name	NA	0	Vessel registration detail; name of the vessel	
Contracting Party Internal Reference Number	IR	0	Vessel registration detail; unique Contracting Party vessel number as ISO-3 flag state code followed by number	
External Registration Number	XR	0	Vessel registration detail; the side number of the vessel	
Relevant Area	RA	М	Activity detail: NAFO Division	
Latitude	LA	M1	Activity detail; position at time of transmission	
Longitude	LO	M1	Activity detail; position at time of transmission	
Daily Catches	CA		Activity detail; cumulative catch by species retained on board (exclusive of discards), either since commencement of fishing in R.A. <sup>2</sup> or last "Catch" report, in pairs as needed.	
species		М	FAO species code	
live weight		М	Live weight in kilograms, rounded to the nearest 100 kilograms	
Discarding species live weight	RJ	M	<ul> <li>Activity detail; discarded catch by species, either since commencement of fishing in R.A.<sup>2</sup> or last "Catch" report, in pairs as needed.</li> <li>FAO species code</li> <li>Live weight in kilograms, rounded to the nearest 100 kilograms</li> </ul>	
Undersize species live weight	US	М	Activity detail; undersize catch by species, either since commencement of fishing in R.A. <sup>2</sup> or last "Catch" report, in pairs as needed. FAO species code Live weight in kilograms, rounded to the nearest 100 kilograms	
Date	DA	М	Message detail; date of transmission	
Time	TI	М	Message detail; time of transmission	
End of record	ER	М	System detail; indicates end of the record	
1 2			t to satellite tracking port" in current fishing trip in the R.A.	

# 2. Observer Report (OBR)

Data Element	Code	Mandatory / Optional	Remarks
Start record	SR	М	System detail; indicates start of record
Address	AD	М	Message detail; destination, "XNW" for NAFO
Sequence Number	SQ	М	Message detail; message serial number in current year
Type of Message	TM	М	Message detail; message type, "OBR" as Observer report
Radio call sign	RC	М	Vessel registration detail; international radio call sign of the vessel
Fishing Gear	GE	М	Activity detail; FAO code for fishing gear
Directed Species <sup>7</sup>	DS	М	Activity detail; FAO species code
Mesh Size	ME	М	Activity detail; average mesh size in millimeters
Relevant Area	RA	М	Activity detail; NAFO Division
Daily Catches	CA	M M	Activity detail; cumulative catch by species retained on board, (exclusive of discards), either since commencement of fishing in R.A. <sup>2</sup> or last "Catch" report, in pairs as needed.
species			FAO species code
live weight	DI	a d	Live weight in kilograms, rounded to the nearest 100 kilograms
Discarding species live weight	RJ	M <sup>1</sup>	Activity detail; discarded catch by species, either since commencement of fishing in R.A. <sup>2</sup> or last "Catch" report, in pairs as needed. FAO species code Live weight in kilograms, rounded to the nearest 100 kilograms
Undersize species live weight	US	M <sup>1</sup>	Activity detail; undersize catch by species, either since commencement of fishing in R.A. <sup>2</sup> or last "Catch" report, in pairs as needed. FAO species code Live weight in kilograms, rounded to the nearest 100 kilograms
Log Book	LB	М	Activity detail; "Yes" or "No" <sup>3</sup>
Production	PR	М	Activity detail; code for the production. See Annex XX(c)
Hails	HA	М	Activity detail; observers verification if the reports made by the captain are correct, "Yes" or "No" <sup>4</sup>
Apparent Infringements	AF	М	Activity detail; "Yes" or "No" <sup>5</sup>
Observer Name	ON	М	Message detail; name of the observer signing the report
Date	DA	М	Message detail; date of transmission
Free Text	MS	$O^6$	Activity detail; for further comments by the observer
Time	TI	М	Message detail; time of transmission
End of record	ER	М	System detail; indicates end of the record

1. Only to be transmitted if relevant

2. Meaning the first "Catch Report" in current fishing trip in the R.A.

3. "Yes" if the observer approves the Log Book entries by the captain

4. "Yes" if the observer approves the Hails transmitted by the captain

5. "Yes" if an infringement is observed

6. Mandatory if "LB" = "No", or "HA" = "No", or "AF" = "Yes".

7. Directed species is the species which represents the greatest catch for that day

# Annex XX (b)

Data to be compiled by Executive Secretary and Forwarded to Inspection Parties

# Catch and Catch Rate Report (Weekly)

Vessel Type	Division	Species	Total Catch	Total Effort	Catch Rate
With observer –Masters					
With observer –					
observer					
Without observer					

By-catch Report (Weekly)

Vessel Type	Division	Species	Total Catch	Total Overall Catch	By-Catch %
With observer – Masters					
With observer –					
observer					
Without observer					

Discards Report (Weekly)

Vessel Type	Division	Species	Total catch	Total Discards	Discard %
With observer –Masters					
With observer –					
observer					
Without observer					

# Annex XX(c) Product Form Codes

Code	Product form
А	Round – Frozen
В	Round – Frozen (Cooked)
С	Gutted Head on – Frozen
D	Gutted Head Off - Frozen
E	Gutted Head Off – Trimmed – Frozen
F	Skinless Fillets – Bone in – Frozen
G	Skinless Fillets – Boneless – Frozen
Н	Skin on Fillets – Bone in – Frozen
Ι	Skin on Fillets – Boneless – Frozen
J	Salted Fish
K	Pickled Fish
L	Canned Products
М	Oil
Ν	Meal Produced from Round Fish
0	Meal Produced from Offal
Р	Other (Specify)

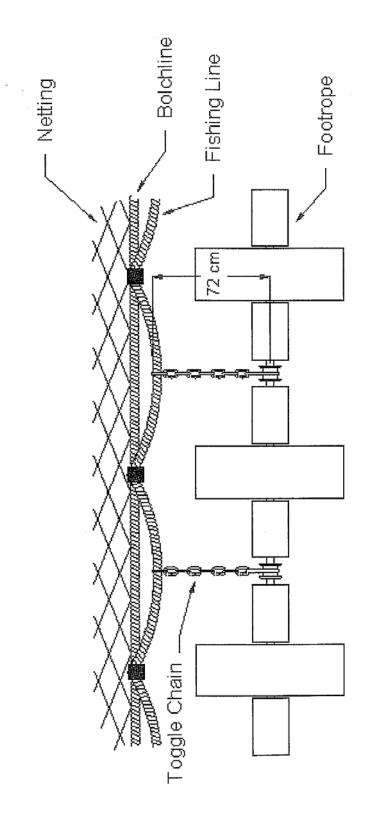
# Annex XXI Shrimp Toggle Chains

Toggle chains are chains, ropes, or a combination of both, which attach the footrope to the fishing line or bolchline at varying intervals.

The terms "fishing line "and "bolchline" are interchangeable. Some vessels use one line only; others use both a fishing line and a bolchline as shown in the sketch.

The toggle chain length should be measured from the center of the chain or wire running through the footrope (center of footrope) to the underside of the fishing line.

The attached sketch shows how to measure the toggle and chain length.



# Annex XXII Data Exchange Format and Protocols

## A. Data transmission format

Each data transmission is structured as follows:

- 1. Data characters in accordance with ISO 8859.1
- 2. Each data transmission is structured as follows:
  - double slash ("//") and the characters "SR" indicate the start of a message;
  - a double slash ("//") and field code indicate the start of a data element;
  - a single slash ("/") separates the field code and the data;
  - pairs of data are separated by space;
  - the characters "ER" and a double slash ("//") at the end indicates the end of a record.

### **B.** Data exchange protocols

Authorized data exchange protocols for electronic transmission of reports and messages between Contracting Parties and the Secretary shall be in accordance with Annex XIX, Rules on Confidentiality.

Category	Data Element	Field code	Туре	Contents	Definitions
System	Start Record	SR			Indicates start of the record
Details	End Record	ER			Indicates end of the record
	Return Status	RS	Char*3	Codes	ACK / NAK = Acknowledged / Not Acknowledged
	Return Error Number	RE	Num*3	001 – 999	Codes indicating errors as received at operation centre, see Annex XXII D2
Message	Address destination	AD	Char*3	ISO-3166 Address	Address of the party receiving the message, "XNW" for NAFO
Details	From	FR	Char*3	ISO-3166 Address	Address of the transmitting party, (Contracting Party)
	Type of Message	TM	Char*3	Code	Code for the message type as
	Sequence Number	SQ	Num*6	NNNNN	Message serial number
	Record Number	RN	Num*6	NNNNN	Serial number of the record in the relevant year
	Record Date	RD	Num*8	YYYYMMDD	Year, month and date
	Record Time	RT	Num*4	ННММ	Hours and minutes in UTC
	Date	DA	Num*8	YYYYMMDD	Year, month and date
	Time	TI	Num*4	ННММ	Hours and minutes in UTC
Vessel	Radio Call Sign	RC	Char*7	IRCS Code	International Radio Call Sign of the vessel
Registration	Vessel name	NA	Char*30		Name of the vessel
Details	Ext. registration	XR	Char*14		Side Number of the vessel
	Flag State	FS	Char*3	ISO-3166	State of registration
	Contracting Party internal ref. number	IR	Char*3 Num*9	ISO-3166 +max. 9N	Unique vessel number attributed by the flag State pursuant to registration
	Port Name	РО	Char*20		Port of registration of the vessel/homeport
	Vessel Owner	VO	Char*60		Name and address of the vessel owner
	Vessel Charterer	VC	Char*60		Name and address of the vessel charterer
Vessel Character. Details	Vessel capacity unit	VT	Char*2 Num*4	"OC"/"LC" Tonnage	According to: "OC" OSLO 1947 Convention /"LC" LONDON ICTM-69 Capacity of the vessel in metric tons
	Vessel Power unit	VP	Char*2 Num*5	0-99999	Indication of which measurement unit applies "HP" or "KW" Total main engine power
	Vessel Length	VL	Char*2 Num*3	"OA"/"PP" Length in meters	Unit "OA" length overall, "PP" length between perpendiculars Total length of the vessel in meters, rounded to the nearest whole meter
	Vessel Type	TP	Char*3	Code	As listed in Annex V.A.
	Fishing Gear	GE	Char*3	FAO Code	International Standard Statistical Classification of the Fishing Gear as Annex VI
	Limited Authorization	LU	Char*3	Yes or No	Yes or No to indicate whether a limited authorization is valid or not

# C. Format for electronic exchange of fisheries monitoring information (The North Atlantic Format)

Category	Data Element	Field code	Туре	Contents	Definitions
Activity Details	Latitude	LA	Char*5	NDDMM (WGS-84)	e.g. //LA/N6235 = 62°35' North
	Longitude	LO	Char*6	E/WDDDMM (WGS- 84)	e.g. //LO/W02134 = 21°34' West
	Latitude (decimal)	LT	Char*7	+/-DD.ddd	Value negative if latitude is in the southern hemisphere <sup>1</sup> (WGS84)
	Longitude (decimal)	LG	Char*8	+/-DDD.ddd	Value negative if longitude is in the western hemisphere <sup>1</sup> (WGS84)
	Trip Number	TN	Num*3	001-999	Number of the fishing trip in current year
	Catch Species	CA	Char*3	FAO species code	The cumulative catch retained on board by species, in kilogram live weight rounded to the nearest 100 Kg since the vessel entered the R.A. or since the
	Quantity		Num*7	0-9999999	last CAX report if such a report is sent, in pairs as needed.
	Quantity onboard Species	OB	Char*3	FAO species Codes	Quantity onboard the vessel by species in kilograms live weight rounded to the nearest 100 Kg, in pairs as needed
	Quantity		Num*7	0-9999999	
	Transferred species Species	KG	Char*3	FAO species Codes	Information concerning the quantities transferred between vessels by species in kilograms live weight rounded to the nearest 100 Kg. whilst operating in
	Quantity		Num*7	0-9999999	the R.A.
	Relevant Area	RA	Char*6	ICES/NAFO Codes	Code for the relevant fishing area
	Directed Species	DS	Char*3	FAO species codes	Code for the species the vessel is targeting. Allow for several species, separated by a space. E.g. //DS/species species species//
	Transhipped From	TF	Char*7	IRCS Code	International Radio Call Sign of the donor vessel
	Transhipped To	TT	Char*7	IRCS Code	International Radio Call Sign of the receiving vessel
	Master Name	MA	Char*30		Name of the vessels master
	Coastal State	CS	Char*3	ISO-3166 3 Alpha Code	Coastal State of Port of Landing
	Predicted Date	PD	Num*8	YYYYMMDD	Estimated date UTC when the master intends to be in port
	Predicted Time	PT	Num*4	ННММ	Estimated time UTC when the master intends to be in port
	Port Name	PO	Char*20		Name of the actual port of landing
Chapter VII	Apparent Infringement	AF	Char*1	Y or N	For onboard observer to report his observations
	Discard Species	RJ	Char*3	FAO Species Code	Detailed information regarding discard in kilograms live weight, in pairs as needed.
	Quantity		Num*7	0 - 9999999	
	Undersize Species	US	Char*3	FAO Species Code	Detailed information regarding undersize catch in kilograms live weight, in pairs as needed.
	Quantity		Num*7	0 - 9999999	
	Daily Catch Species	CA	Char*3	FAO species code	The cumulative catch retained on board by species, in kilogram live weight rounded to the nearest 100 Kg since the vessel entered the R.A. or since the
					last CAX report if such a report has been sent, in
ļ	Quantity		Num*7	0-9999999	pairs as needed.
	Mesh Size	ME	Num*3	0 – 999	Average mesh size in millimetres
	Production	PR	Char*3	Code	Code for the production Annex XX(c)
	Log Book	LB	Char*1	Y or N	For onboard observer to approve the entries in the vessels log book

Hails	HA	Char*1	Y or N	For onboard observer to approve the hails sent from the vessel
Observer Name	ON	Char*30	Text	Name of the onboard observer
Free Text	MS	Char*255	Text	Activity detail; for further comments by observer

<sup>1</sup> The plus sign (+) does not need to be transmitted; leading zeros can be omitted.

### D. 1) Structure of reports and messages as laid down in Annex IX and Annex X when forwarded by Contracting Parties to the Secretary.

Where appropriate, each Contracting Party shall retransmit to the Secretary reports and messages received from its vessels in accordance with Articles 25 and 26; subject to the following amendments:

- the address (AD) shall be replaced by the address of the Secretary (XNW)
- the data elements "record date" (RD), "record time" (RT), "record number" (RN) and "from" (FR) shall be inserted.

# D. 2) Return messages.

If a Contracting Party so requests, the Secretary shall send a return message every time an electronic transmission of a report or message is received.

#### A) Return message format:

Data Element	Field Code	Mandatory/ Optional	Remarks
Start Record	SR	М	System detail; indicates start of record
Address	AD	М	Message detail; destination, Contracting Party sending the report
From	FR	М	Message detail; XNW is NAFO (who is sending the return message)
Type of message	TM	М	Message detail; message type RET for return message
Radio call sign	RC	0	Reporting detail; international radio call sign of the vessel, copied from the report which is received.
Sequence number	SQ	0	Reporting detail; serial number of the report from the vessel in the relevant year, copied from the report which is received.
Return Status	RS	М	Reporting detail; code showing whether the message is acknowledged or not (ACK or NAK)
Return error number	RE	0	Reporting detail; number showing the type of error. See table B) for return error numbers.
Record number	RN	М	Reporting detail; record number of the message which is received
Date	DA	М	Message detail; date of transmission
Time	TI	М	Message detail; time of transmission
End of Record	ER	М	System detail; indicates end of the record

### **B)** Return error numbers

	Err	ors	
Subject/Article:	Follow up action required	Accepted	Error Cause
Communication	101		Message is unreadable
	102		Data value or size out of range
	104		Mandatory data missing
	106		Unauthorized data source
		150	Sequence error
		151	Date / Time in the future
Article 19		250	Attempt to re-Notify a vessel
		251	Vessel is not Notified
Article 26	302		Transhipment prior to Catch on Entry
	303		Catch on Exit prior to Catch on Entry
	304		No position received (TRA, COX)
		350	Position without Catch on Entry

# E. Types of reports and messages

Annex	Provisions	Code	Message / Report	Remarks
IV. A	Article 19	NOT	Notification	Notification of authorized fishing vessels
IX	Article 25(1)	ENT POS EXI	Entry Position Exit	VMS messages
	Article 25 (5)	MAN	Manual position	Reports transmitted by fishing vessels with a defective satellite tracking device to the Contracting Party
Х	Article 26 (1a)	COE	Catch on Entry	Report transmitted by fishing vessels, prior to entering the R.A.
	Article 26(1c)	CAT	Catch	Catch prior to entry and exit from Div. 3L
	Article 26 (1d)	TRA	Transhipment	Report on quantities on-loaded or off-loaded in the R.A.,
	Article 26 (1d)	POR	Port of Landing	Report on catch onboard and weight to be landed
	Article 26 (1b)	COX	Catch on Exit	Report transmitted by fishing vessels, prior to leaving the R.A.
XXII.D	Article 25 (1) Article 26 (2)	RET	Return	Automatic electronic message pursuant to reception of records
XX (a)(1)	Article 57 (6)	CAX	Catch	Daily Catch report
XX(a)(2)	Article 57 (6)	OBR	Observer	Daily Observer report

# ANNEX XXIII Construction and Use of Boarding Ladders

- 1. A boarding ladder shall be provided which shall be efficient for the purpose of enabling inspectors to embark and disembark safely at sea. The boarding ladder shall be kept clean and in good order.
- 2. The ladder shall be positioned and secured so that:
  - (a) it is clear of any possible discharges from the vessel;
  - (b) it is clear of the finer lines and as far as practicable in the midlength of the vessel;
  - (c) each step rests firmly against the vessel's side.
- 3. The steps of the boarding ladder shall:
  - (a) be of hardwood or other material of equivalent properties, made in one piece free of knots; the four lowest steps may be made of rubber of sufficient strength and stiffness, or of other suitable material of equivalent characteristics;
  - (b) have an efficient non-slip surface;
  - (c) be not less than 480 mm long, 115 mm wide, and 23 mm in thickness, excluding any non-slip device or grooving;
  - (d) be equally spaced not less than 300 mm or more than 380 mm apart;
  - (e) be secured in such a manner that they will remain horizontal.
- 4. No boarding ladder shall have more than two replacement steps which are secured in position by a method different from that used in the original construction of the ladder and any steps so secured shall be replaced, as soon as reasonably practicable, by steps secured in position by the method used in the original construction of the ladder. When any replacement step is secured to the side ropes of the boarding ladder by means of grooves in the side of the step, such grooves shall be in the longer sides of the steps.
- 5. The side ropes of the ladder shall consist of two uncovered manila or equivalent ropes not less than 60 mm in circumference on each side; each rope shall be left uncovered by any other material and be continuous with no joints below the top step; two main ropes, properly secured to the vessel and not less than 65 mm in circumference, and a safety line shall be kept at hand ready for use if required.
- 6. Battens made of hardwood, or other material of equivalent properties, in one piece, free of knots and between 1,8 and 2 m long, shall be provided at such intervals as will prevent the boarding ladder form twisting. The lowest batten shall be on the fifth step from the bottom of the ladder and the interval between any batten and the next shall not exceed nine steps.
- 7. Means shall be provided to ensure safe and convenient passage for inspectors embarking on or disembarking from the vessel between the head of the boarding ladder or of any accommodation ladder or other appliance provided. Where such passage is by means of a gateway in the rails or bulwark, adequate handholds shall be provided. Where such passage is by means of a bulwark ladder, such ladder shall be securely attached to the bulwark rail or platform and two handhold stanchions shall be fitted at the point of boarding or leaving the vessel not less than 0,70 m or more than 0,80 m apart. Each stanchion shall be rigidly secured to the vessel's structure at or near its base and also at a higher point, shall be not less than 40 mm in diameter, and shall extend not less than 1,20 m above the top of the bulwark.
- 8. Lighting shall be provided at night so that both the boarding ladder overside and also the position where the inspector boards the vessel shall be adequately lit. A lifebuoy equipped with a self-igniting light shall be kept at hand ready for use. A heaving line shall be kept at hand ready for use if required.
- 9. Means shall be provided to enable the boarding ladder to be used on either side of the vessel. The inspector in charge may indicate which side he would like the boarding ladder to be positioned.
- 10. The rigging of the ladder and the embarkation and disembarkation of an inspector shall be supervised by a responsible officer of the vessel. The responsible officer shall be in radio contact with the bridge.
- 11. Where on any vessel constructional features such as rubbing bands would prevent the implementation of any of these provisions, special arrangements shall be made to ensure that inspectors are able to embark and disembark safely.

# **ANNEX 1 TO CHAPTER Ibis**

### **Terms of Reference**

### Ad Hoc Working Group of Fishery Managers and Scientists on Vulnerable Marine Ecosystems

#### Structure:

An ad hoc Working Group of Fishery Managers and Scientists on Vulnerable Marine Ecosystems is established in 2008 which reports to the Fisheries Commission, consults with Scientific Council, and provides recommendations to Fisheries Commission.

The Working Group shall be comprised of fishery managers and scientists from Contracting Parties supported by advisors, as required, up to a maximum of three participants per Contracting Party. The Chair/Vice-chair shall be selected from participating fishery managers and scientists with both a fishery manager and a scientist represented in the two positions.

Consideration shall be given by the Fisheries Commission in 2010 to the continuation or dissolution of the working group.

#### **Objective:**

The main objective of the Working Group is to make recommendations to Fisheries Commission on the effective implementation of measures to prevent significant adverse impacts on vulnerable marine ecosystems.

#### Specific Duties:

The Working Group shall:

- 1. In examining the advice of Scientific Council to Fisheries Commission, evaluate risk and make recommendations on mitigation strategies and measures to avoid significant adverse impacts on vulnerable marine ecosystems, drawing on relevant international information<sup>1</sup>.
- 2. Develop operational procedures in 2008 in relation to encounters of vulnerable marine ecosystems to prevent significant adverse impacts.
- 3. Review and finalize the attached Exploratory Fishery Protocol for new fishing areas including the development of templates for elements of the protocol for adoption by the Fisheries Commission in 2008.

#### Meetings:

The Working Group will meet at least once annually between the Meeting of Scientific Council and the Annual Meeting of NAFO and shall communicate regularly through teleconferences and electronically, as required.

<sup>&</sup>lt;sup>1</sup>Including but not limited to the pending FAO International Guidelines for the Management of Deep-Sea Fisheries in the High Seas

### **Exploratory Protocol for New Fishing Areas**

The Working Group of Fishery Managers and Scientists on Vulnerable Marine Ecosystems will make recommendations on an Exploratory Fishery Protocol for New Fishing Areas. Until Fisheries Commission adopts a new protocol, the following protocol will apply.

The Exploratory Fishery Protocol for New Fishing Areas shall include:

- A harvesting plan which outlines target species, dates and areas. Area and effort restrictions should be considered to ensure fisheries occur on a gradual basis in a limited geographical area.
- A mitigation plan including measures to prevent significant adverse impact to vulnerable marine ecosystems that may be encountered during the fishery.
- A catch monitoring plan that includes recording/reporting of all species caught, 100% satellite tracking and 100% observer coverage. The recording/reporting of catch should be sufficiently detailed to conduct an assessment of activity, if required.
- A data collection plan to facilitate the identification of vulnerable marine ecosystems/species in the area fished.

Exploratory fisheries shall not commence until this information has been provided to the Executive Secretary and forwarded to all Contracting Parties and the Scientific Council for information.